

Friday, January 5, 2024

PLEASE MUTE YOUR MICROPHONE

Lillian Kuri, Commission Chair Joyce Pan Huang, Director Michael Bosak, Administrator







Preamble

IN COMPLIANCE WITH NOTIFICATION REQUIREMENTS OF OHIO'S OPEN MEETING LAW AND SECTION 101.021 OF THE CODIFIED ORDINANCES OF CLEVELAND, OHIO, 1976, NOTICE OF THIS MEETING HAS BEEN PUBLICLY POSTED.

ALL BOARDS AND COMMISSIONS UNDER THE PURVIEW OF THE CITY PLANNING DEPARTMENT CONDUCTS ITS MEETINGS ACCORDING TO ROBERT'S RULES OF ORDER. ACTIONS DURING THE MEETING WILL BE TAKEN BY VOICE VOTE. RECUSALS FROM ANY VOTE DUE TO A CONFLICT OF INTEREST SHOULD BE STATED FOR THE RECORD PRIOR TO THE TAKING OF ANY VOTE.

IN ORDER TO ENSURE THAT EVERYONE PARTICIPATING IN THE MEETING HAS THE OPPORTUNITY TO BE HEARD, WE ASK THAT YOU USE THE RAISE HAND FEATURE BEFORE ASKING A QUESTION OR MAKING A COMMENT. THE RAISE HAND FEATURE CAN BE FOUND IN THE PARTICIPANTS PANEL ON THE DESKTOP AND MOBILE VERSION AND ACTIVATED BY CLICKING THE HAND ICON. PLEASE WAIT FOR THE CHAIR OR FACILITATOR TO RECOGNIZE YOU AND BE SURE TO SELECT UNMUTE AND ANNOUNCE YOURSELF BEFORE YOU SPEAK. WHEN FINISHED SPEAKING, PLEASE LOWER YOUR HAND BY CLICKING ON THE RAISE HAND ICON AGAIN AND MUTE YOUR MICROPHONE.

WE WILL ALSO BE UTILIZING THE CHAT FEATURE TO COMMUNICATE WITH PARTICIPANTS. THE CHAT FEATURE CAN BE ACTIVATED BY CLICKING THE CHAT BUTTON LOCATED ON THE BOTTOM OF THE WEBEX SCREEN.



CALL-IN USERS CAN UNMUTE BY USING *6



Preamble

ALL MEETING ACTIVITY IS BEING RECORDED VIA THE WebEx PLATFORM. THESE PROCEEDINGS ARE ALSO BEING LIVE STREAMED VIA YouTube.

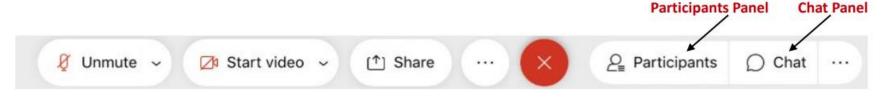
ALL REQUESTS TO SPEAK ON A PARTICULAR MATTER SUBMITTED THROUGH PROPER CHANNELS HAVE BEEN CONSIDERED. WE HAVE ALSO RECEIVED EMAILS FROM THOSE WHO HAVE PROVIDED WRITTEN COMMENT ON A PARTICULAR MATTER. PROPER CHANNELS FOR COMMENTS ARE LISTED BELOW.

COMMUNICATION WITH MEMBERS OF THIS BODY MUST FOLLOW PROPER CHANNELS FOR CONSIDERATION.
ANY COMMENTS RECEIVED BY THE WEDNESDAY 12:00 PM DEADLINE ARE COLLECTED BY CITY PLANNING STAFF AND DISSEMINATED TO THE COMMISSION MEMBERS PRIOR TO ANY SCHEDULED MEETING.

Proper channels for public comment:

- Sending an e-mail to the cityplanning@clevelandohio.gov address with a comment or a letter
- Calling and/or leaving a message at 216-664-2210
- Sending a letter or dropping off comments at City Hall (601 Lakeside Avenue, Suite 501, Cleveland, OH 44114)





Conditional Use: Townhouse In Two-Family District



Conditional Use

January 5, 2024



For PPN# 002-08-074

Address: 1268 West 67th Street

Representative: Christopher Roberts, RDG

Ward 15- Councilmember Spencer **SPA: Detroit Shoreway**

PLANNING COMMISSION / DESIGN REVIEW APPLICATION

Old Lot 41 Townhomes – 1268 W 67th Street, Cleveland OH



Table of Contents

Project Summary	
Site Location Map (District Level)	3
Site Context Plan	(
Existing Conditions Plan	
Site Plan	
Section / Elevation Drawings	1
Floor Plans	
Floor 1	12
Floor 2	13
Illustrative Renderings	14
Materials	

Project Summary

The developers will be consolidating parcels 00208074 and 00208075 at 1268 W 67th Street then splitting them to retain the existing home on the northern portion of the lot and developing a fee simple, two-family townhome structure with attached garages on the southern portion of the lot. The two-family townhome structure is the focus of this application.

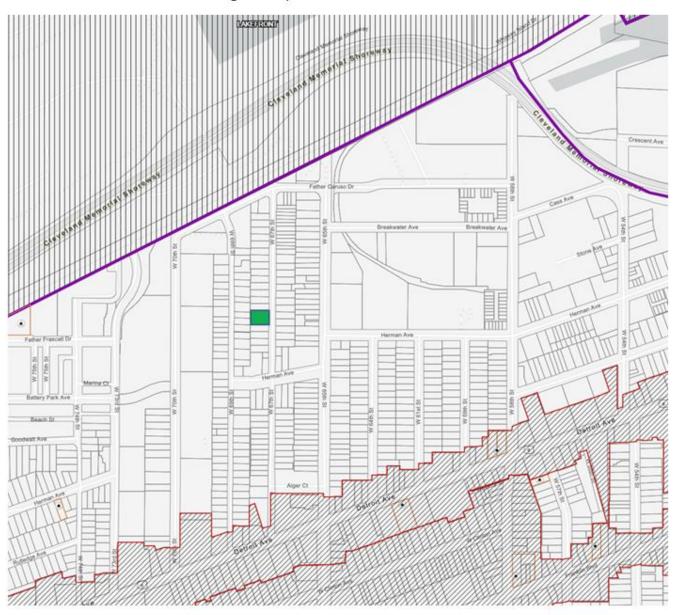
Each townhome will be two stories and roughly 2,000 ft/sq and will be designed to accommodate age-in-place living. To achieve this concept, the first floor will contain all principal amenities including an option for a primary suite. The second floor will consist of the featured primary suite, an additional bedroom (office), a wet bar, and a wrap-around porch. In total the home will incorporate 3 bedrooms and 3.5 bathrooms. We believe this will be a highly marketable concept for potential buyers who want to stay in this close-knit neighborhood and ensure they have a practical living situation for decades to come. This concept would provide a unique option to the three or four floor walk-up townhomes that dominate new construction being offered in the Near West Side neighborhoods. The design itself mimics the brick retail façades that can still be found in this historic Italian neighborhood.

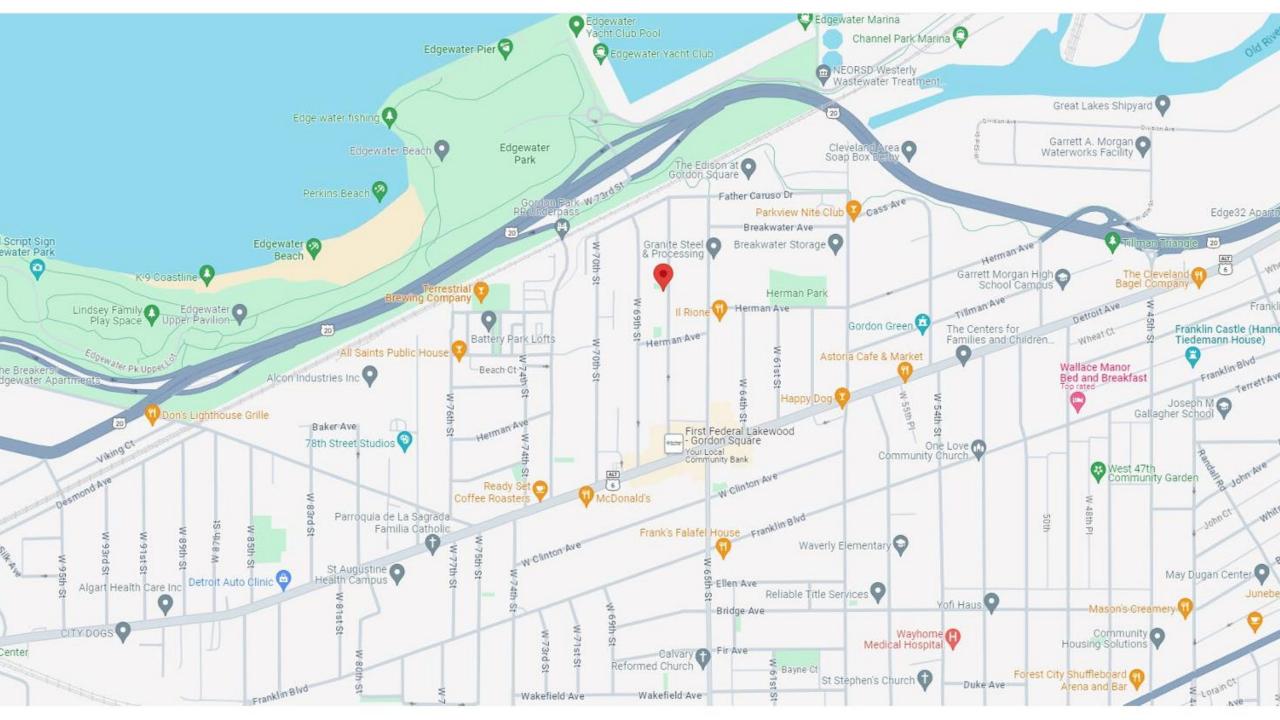
Mark Reinhold is the architect, Civic Builders in the construction group, and Barry Insulation will be handling the green rating.

The acquisition cost is roughly \$300,000 and the development costs will be roughly \$1,000,000.

Site Location Map (District Level)

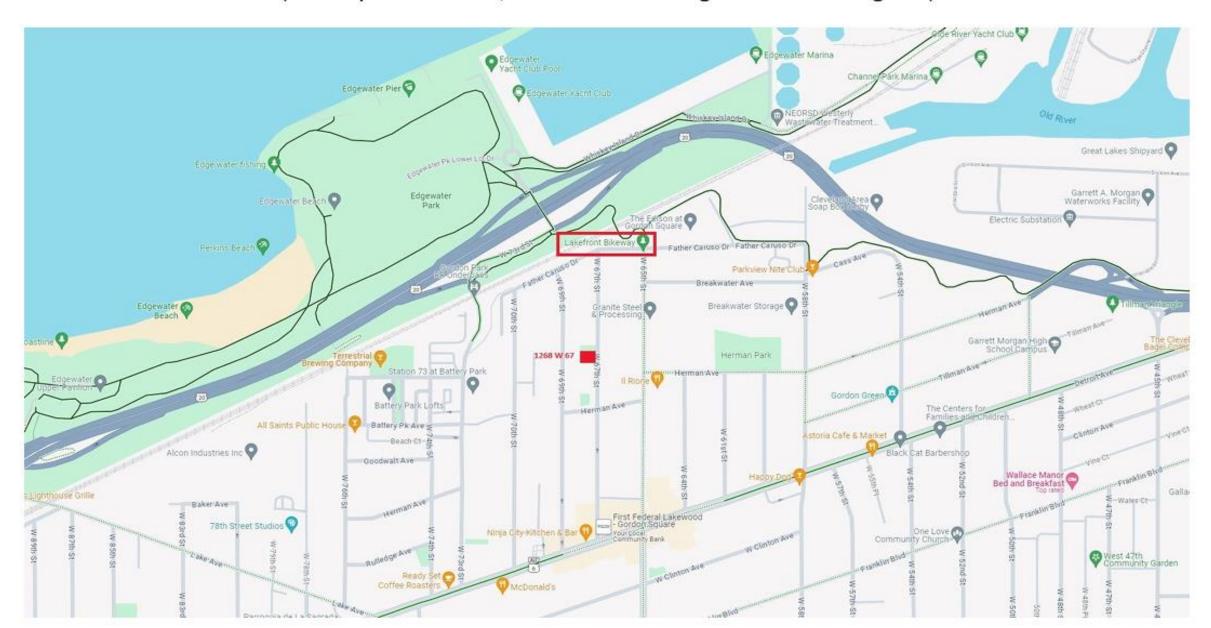
The site is less than one half mile from the Gordon Square Arts district at Detroit Avenue and W 65th Street to the south, and less than one half mile from Edgewater park and the lakefront to the north.





PROXIMITY TO LAKEFRONT BIKEPATH

The site is less than one half mile from the Lakefront Bikeway path. (Bikeway trails in black, bike street lanes in green and dotted green)




Existing Conditions Plan

1268 W67TH LOOKING WEST AT SITE



1268 W67TH LOOKING SW AT SITE (LOT & EXSITING HOME)







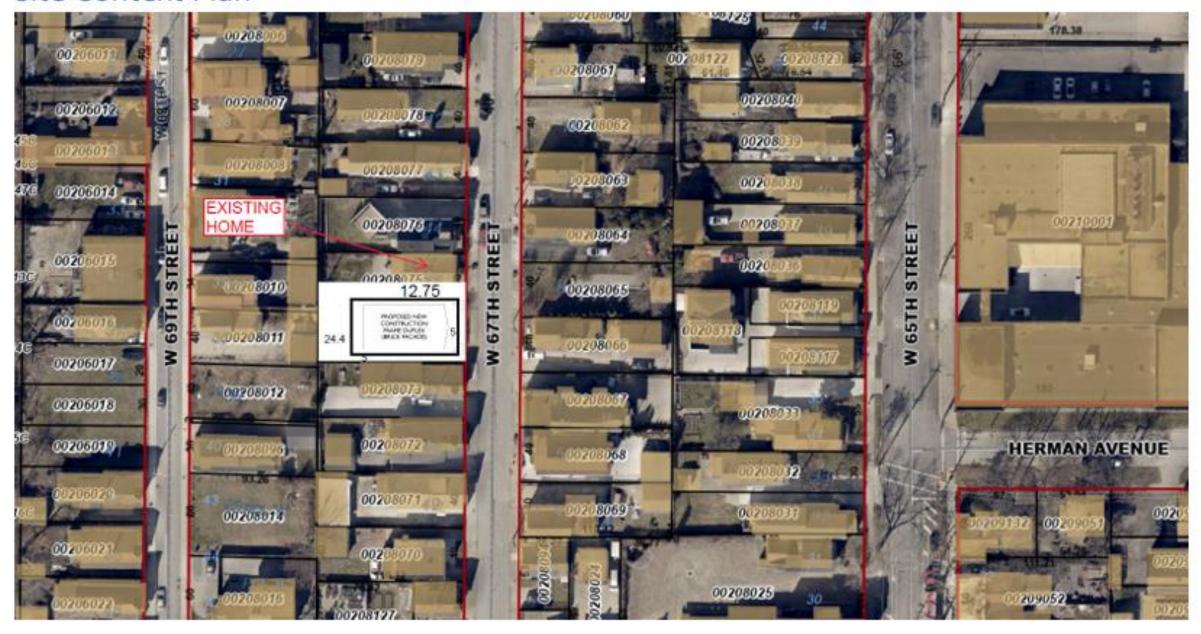
W67TH NEIGHBORHOOD CONTEXT PHOTOS

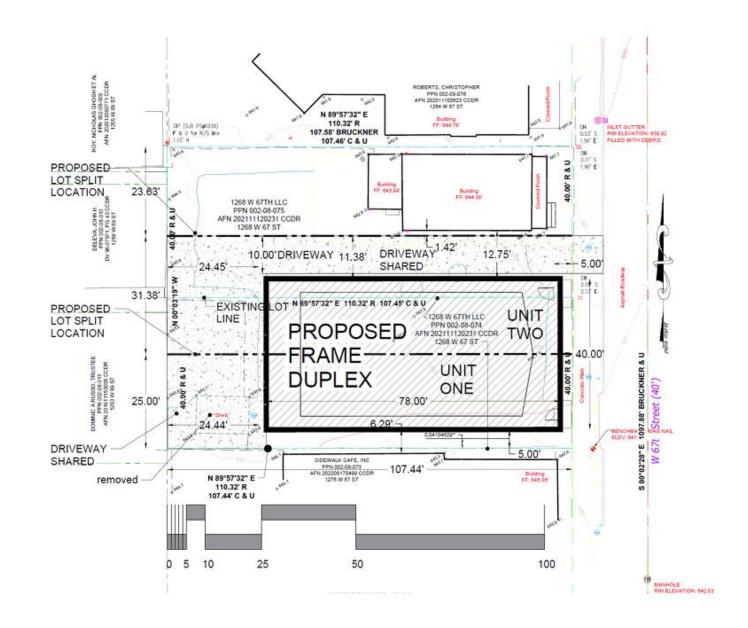




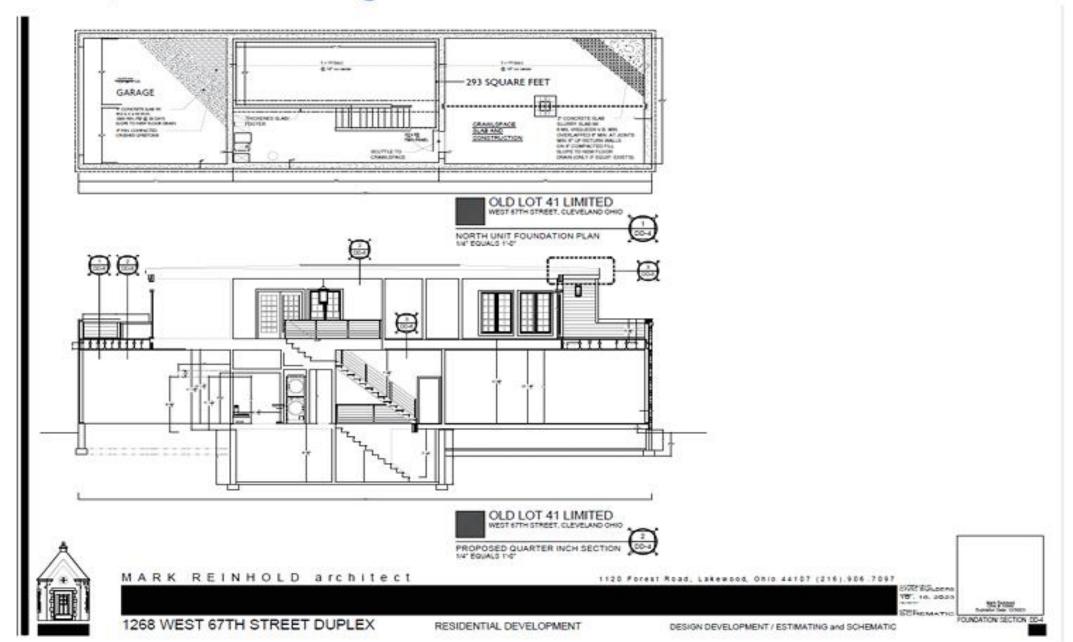


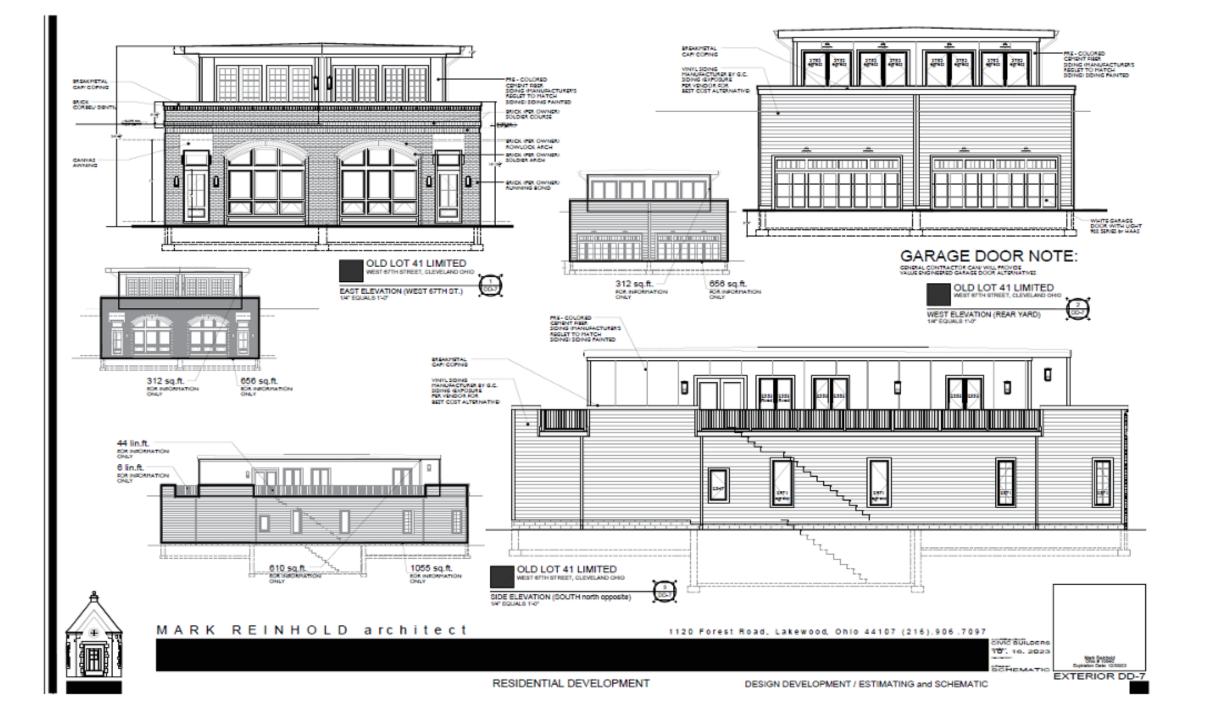
Site Context Plan





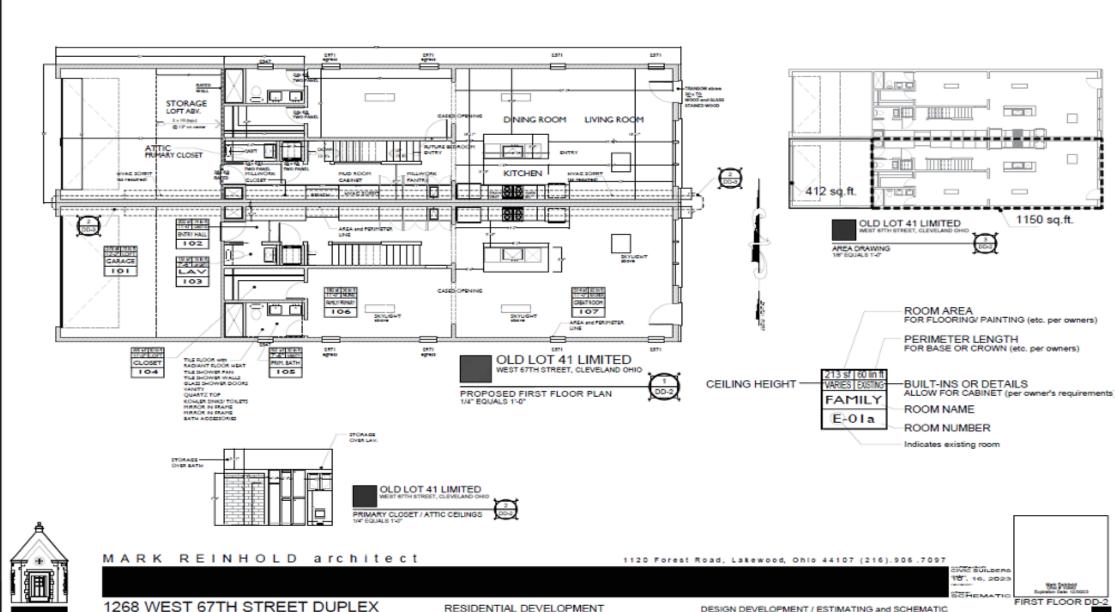
Section / Elevation Drawings

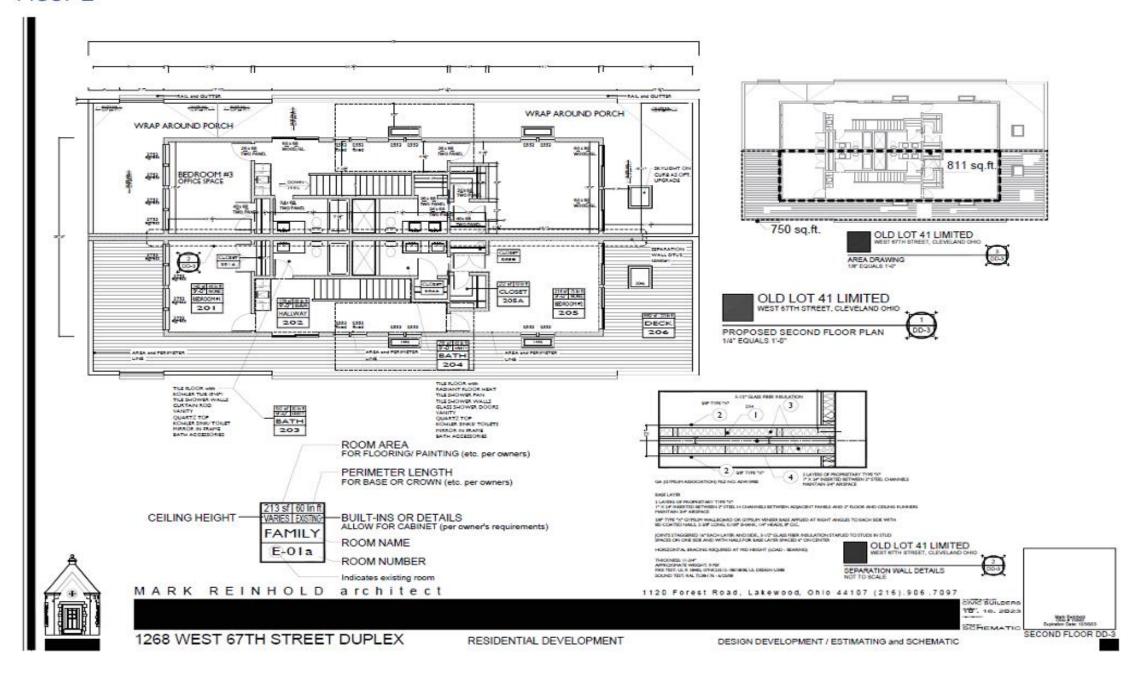




Floor Plans

Floor 1





Illustrative Renderings

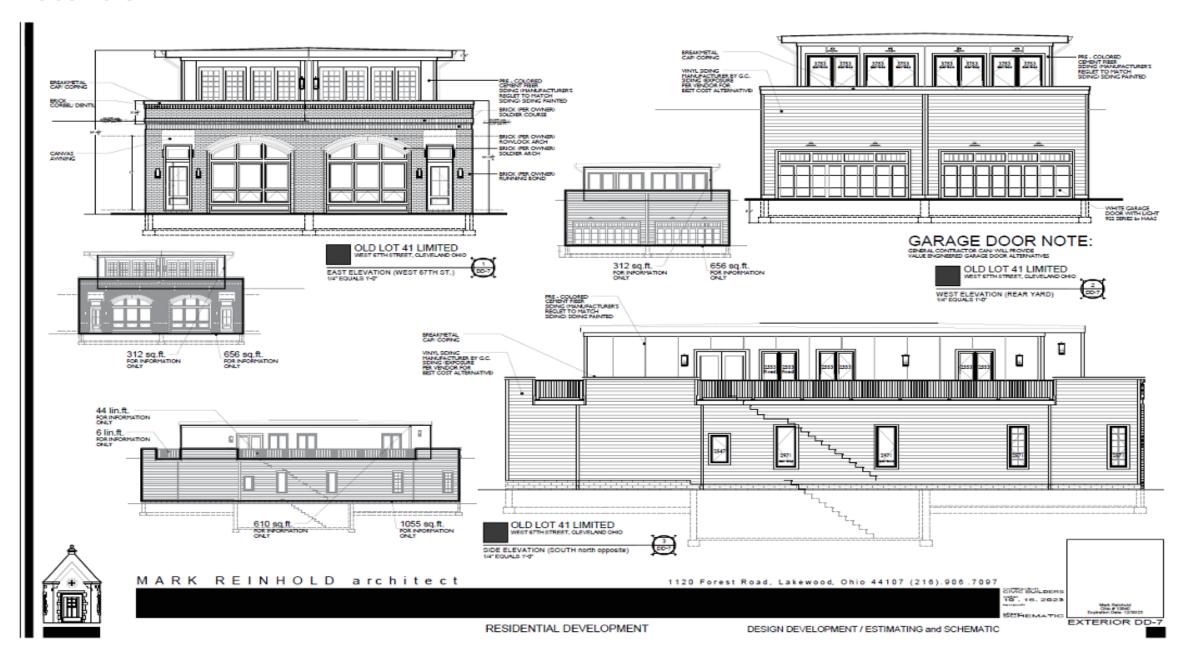








Materials



Lot Consolidations/Splits



Lot Consolidations/Splits

January 5, 2024



For PPN# 004-19-238

Address: 2373 West 7th Street

Representative: Todd Burger, Property Owner

Ward 3- Councilmember McCormack


SPA: Tremont

Lot Split Plan

Todd Burger & Kristie Beck Owners

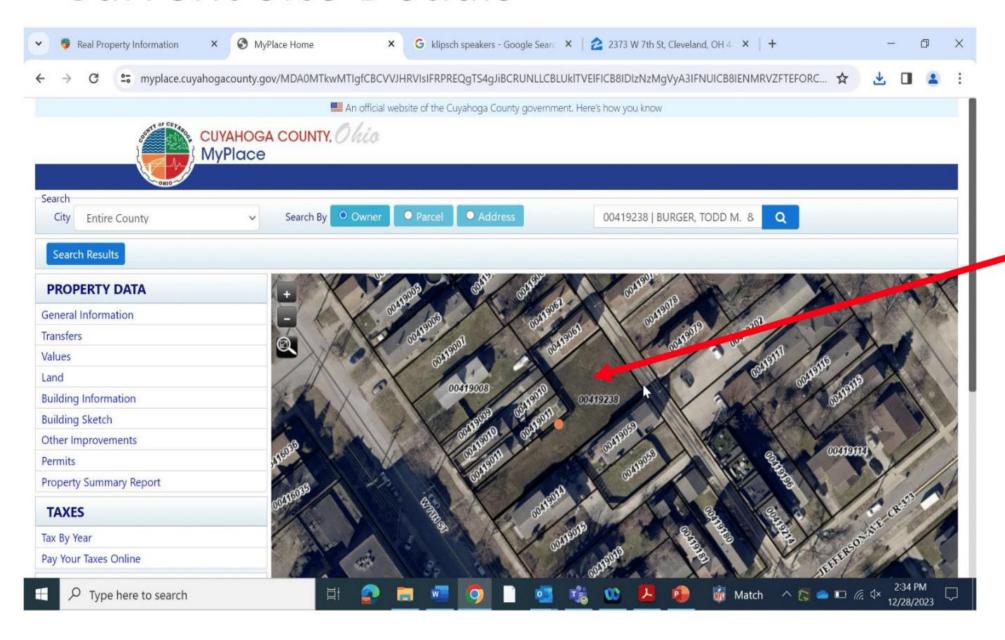
Lot Number: 004-192-38

Location - Tremont Neighborhood



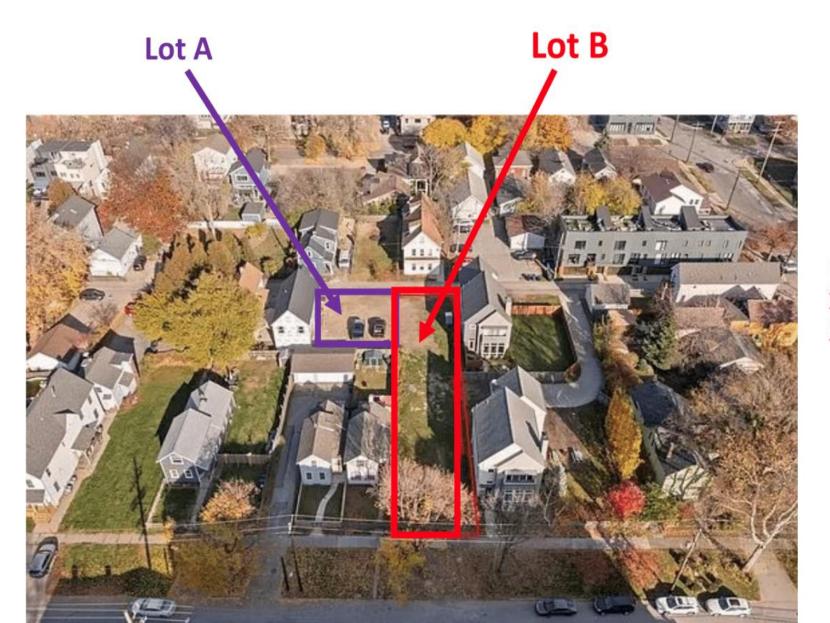


Current Site Detials



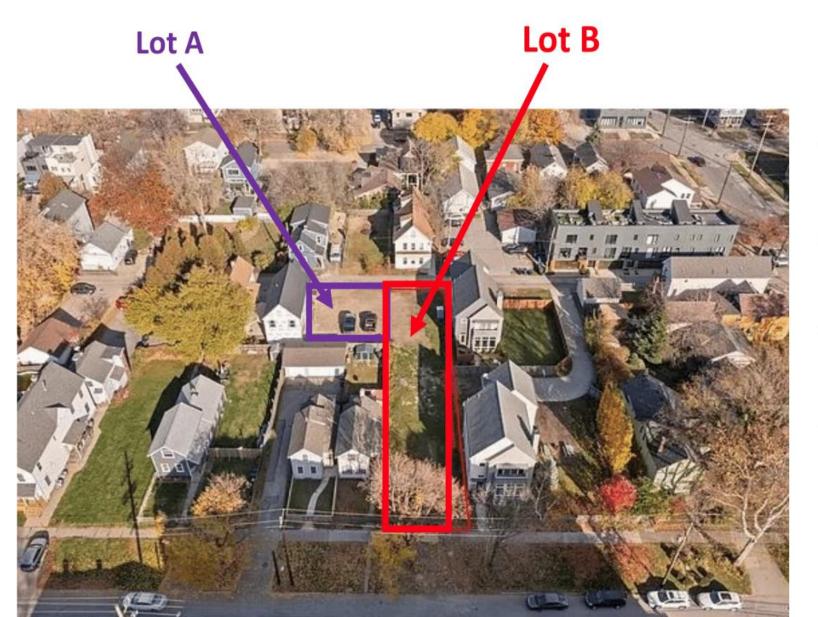
Lot# 004-192-38

Central Tremont Neighborhood – Aerial Views



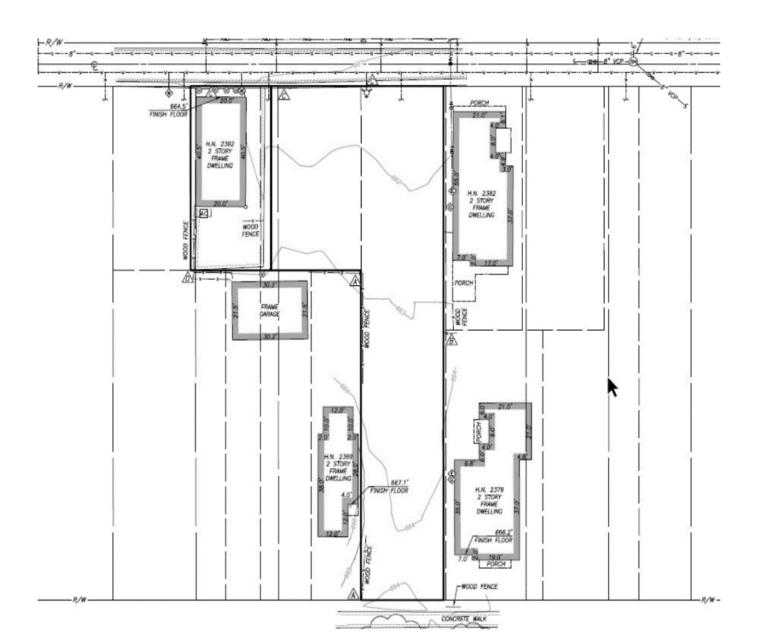
Owners previously combined Lots A & B to form single Lot - now registered with Recorder Office

Proposal Site Plan – Split Lots to Original Platting



- Requesting to split and return lots to original platting
- Owner retaining separate title and ownership to Lot A
- Owner currently marketing Lot B for sale
- No mortgage, liens or debts on either lot

Proposal Site Plan – Split Lots to Original Platting



- Survey of Lots
- PDF of Survey attached to Presentation

Northeast Design Review



Northeast Design Review

January 5, 2024



NE2023-029 – Stephen Howe School Site Development: Seeking Conceptual Approval

Project Address: 1000 Lakeview Road

Project Representative: Jesse Sweigart, LDA Architects

Ward 9- Councilmember Conwell

SPA: Glenville

STEPHEN E. HOWE SCHOOL SITE

REVITALIZATION STRATEGIES 1000 LAKEVIEW ROAD CLEVELAND, OHIO



2012 AERIAL IMAGE



NUMBER	DESCRIPTION		
01	COVER PAGE		
12	EXISTING AERIAL IMAGE		
03	EXISTING MAPS		
14	PARCEL AND LANDBANK INFORMATION		
05	NEIGHBORHOOD PLAN		
06	PROPOSED HOWE SITE PLAN		
07	CONCEPTUAL RENDERINGS		
08	CONCEPTUAL RENDERINGS		
19	CONCEPTUAL RENDERINGS		
10	CONCEPTUAL RENDERINGS		
11	CONCEPTUAL RENDERINGS		
12	ELEVATIONS		

UNIT COUNT:

PHASE I: 42 TOWNHOMES

-8 (2) BEDROOM UNITS -32 (3) BEDROOM UNITS -2 (4) BEDROOM UNITS

16 SINGLE FAMILY HOMES

-(4) BEDROOMS

PHASE II: 10 TOWNHOMES

-4 (2) BEDROOM UNITS -5 (3) BEDROOM UNITS -1 (4) BEDROOM UNITS

TOTAL: **68 RESIDENCES**

> -12 (2) BEDROOM UNITS -37 (3) BEDROOM UNITS -3 (4) BEDROOM UNITS -16 SINGLE FAMILY HOMES

PARKING SPACES:

PHASE I: 67 TENANT SPACES

PHASE II: 12 TENANT SPACES

79 SPACES TOTAL = 1.5 SPACES PER UNIT

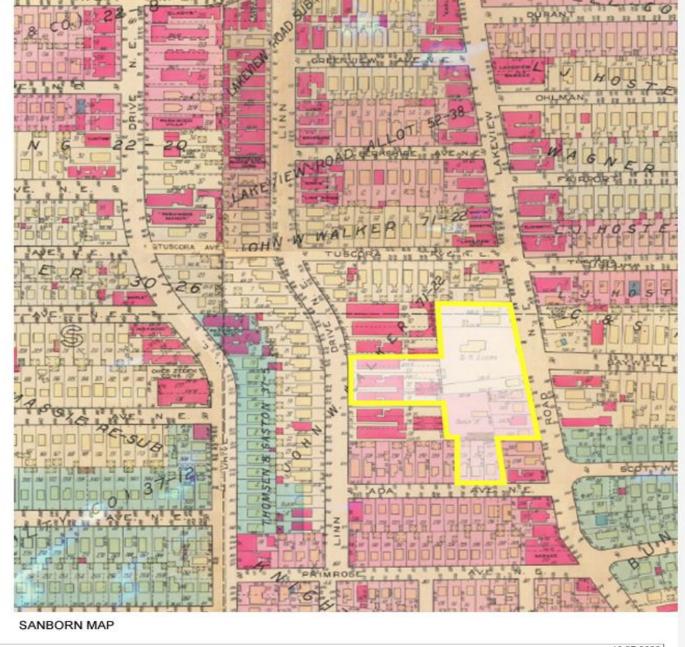
STREET: 14 NEW ON STREET PARKING SPACES





ZONING MAP

MF = MULTIFAMILY 2F = TWO FAMILY



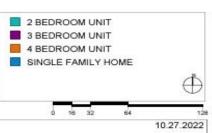












PROPOSED HOWE SITE PLAN STEPHEN E HOWE REVITALIZATION STRATEGIES









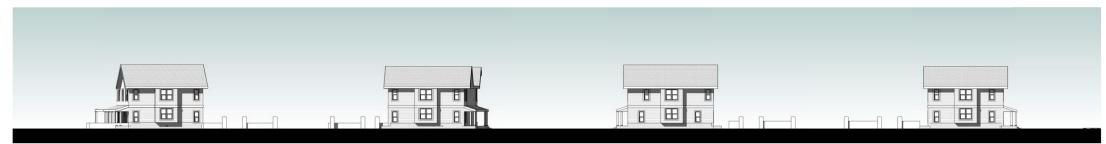












PRIVATE ROAD ELEVATION



LINN ELEVATION



LAKEVIEW ELEVATION



Northeast Design Review

January 5, 2024



NE2023-030 – Hough Community Green Space: Seeking Final Approval

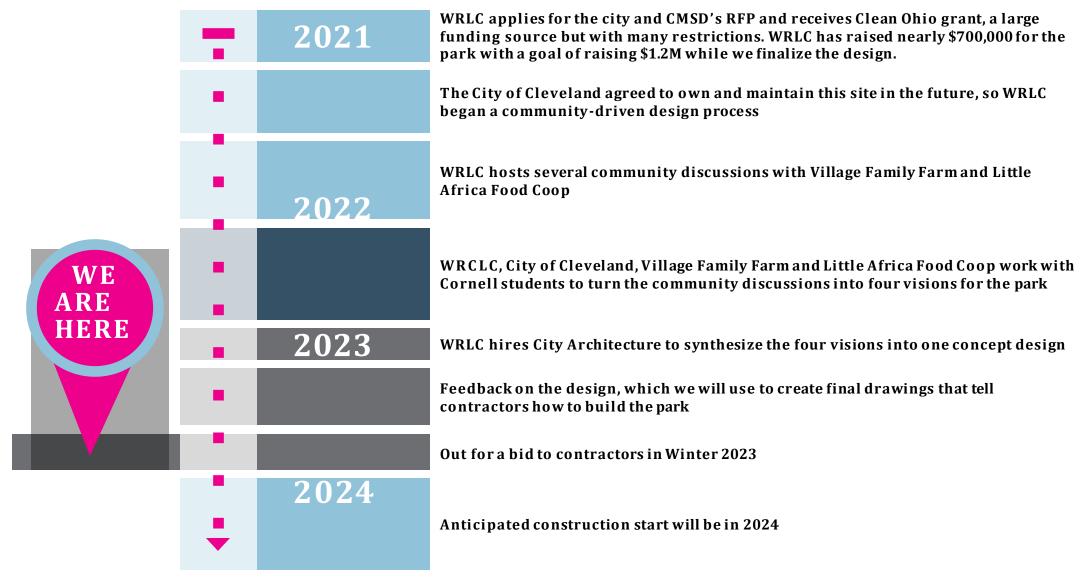
Project Address: 1596 East 86th Street

Project Representative: Alex Pesta, City Architecture

Ward 7- Councilmember Howse-Jones

SPA: Hough

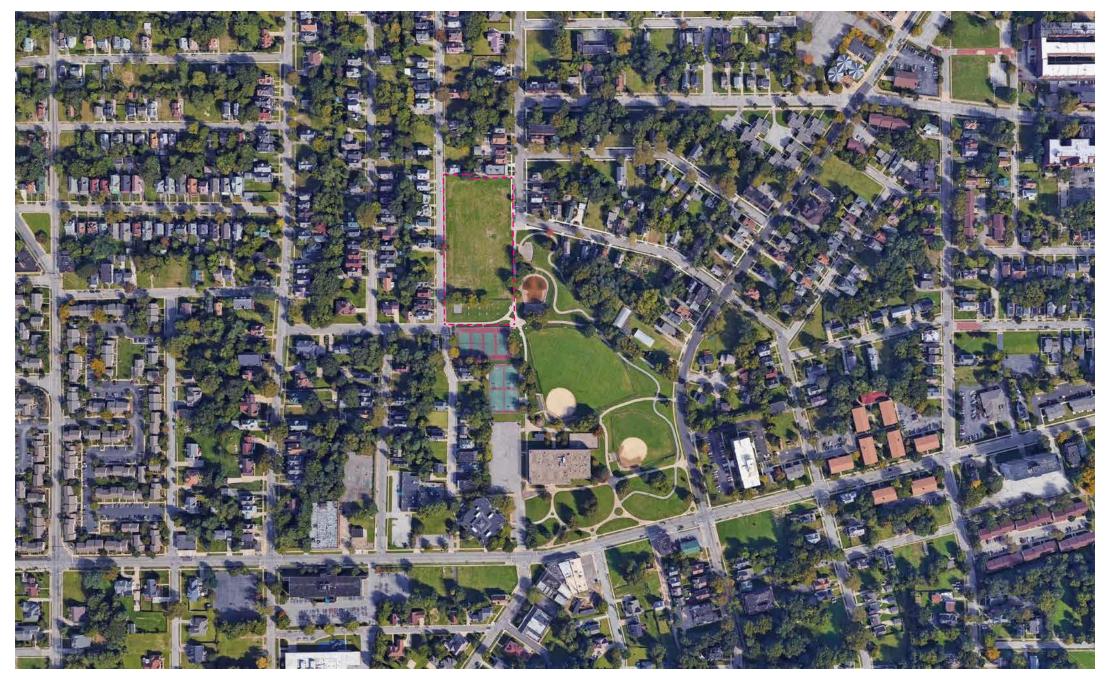
HOUGH COMMUNITY GREEN SPACE | TIMELINE



Our approach is that the creation of the Hough Community Green Space is an ongoing process, and we are excited to share these updates and more to keep the process moving forward.

Hough Community Green Space

Western Reserve Land Conservancy
City Architecture | Andrew Sargeant





Hough Community Green Space | Historic Imagery

Western Reserve Land Conservancy City Architecture | Andrew Sargeant


COMMUNITY DISCUSSIONS

SEPTEMBER 2021

Prempt 2 - Thus to Place: What ties you to this piece? Share	mamorias and draw connections with atliers.
Comp 1	STATISTICS OF ASSESSMENT AND ASSESSMENT ASSE
ove reighborhood: great focution, family roots: 30 year reciden	
Orginally from Toledo: Currently in Hough, Residents connect by	haved interest in community
born & raised in Wough, Moved into family home, involved in con-	mannly garden, Love what a going are in the neighborhood. Remembers the building of Thurgood, want to see connections similar to other neighborhoods
ESSIVEL resident - living have since \$565. Connected and stakeho	
Experiences in many Eleveland neighborhoods. Working at V& ho	spital, liken the tect that meghboood is developing and gittioning
areating the few of neighborhoods, Positive image	
Green 2	
Life long resident at 6.75th & Hough, cover the neighborhood. Play	
Visitor to neighborhood. Connected to Fannia Leuria. Family open	
Visitor to Hough, Long term Clevelander, Artist and long time gar-	lener. Connected through art and her love of Cleveland.
Connected to the farm through partnerships. Love to live within t	
Snew up at Hough, Connections through school. Part of the seight	swhood through famory. Community is special.
Former roots inforcund Hough on 6 seth & St. Clair, Love sponetry	(time at the green house
Group 2	CONTRACTOR AND
sive on corner of markiness. Owns four lets in noighborhood for Ri	wer gardens, donnected to be autitioption of neighborhood, incuse books over the park.
Lifelong resident. Totally connected to the Blough neighborhood.	Successful in connecting to people in neighborhood. Food systems fellowship resignant
roots in Hough with grandmather, Relationship with Village Fami	by Forms and Afficia House international African American Museum of Clovelons.
Founder of Village Family Farms. Former resident for over \$0 year	s. Convently a trustriess owner. Want to be part of the development process.
Group 1	Marie Commission Commission (1986) And Commission Commi
Africa House Arts & Cultural, Greenspace Landscaping HDGC assist	ing reprisent all and comment all landscaping
	connecting all gusteners. Want its be part of that project, I ong term retident.
E 65th & sinwood - 10 year rusidont. Connected to youth sports at	
are long resident with family ties. Cond neighbors, senses, interes	ded to the change.
former resident of £ swth & Hough, Husband is a stakeholder and	mupling in project.
30 year resident family ties, Nome depare, fore outdoors, Mothe	of respitor cod. Some striction started over business because (std.) entreprenses

Group 1		6	iroup 2	
Role	Special	Role	Special	
Education/Learning	Peaceful	Outdoors play	Stronger connection	
Playing/Recreation	Mental health	Experatation	Peace	
Growing/Gardening	Spiritual	Lakes, parks, garden	Family connection	
Loss of land	Grounding	Fear of the unknown	Freedom	
Technology	Provides a sense of purpose		Creativity	
Fear of unknown	Connection to us as a people		Sustainability	
Lifestyle/Choices	Creating natural space		1.000 m/a/1-00V/A	
	Teaches caretaking of our environment			
	ONLY SHIP IN			
Group 3		(iroup 4	
Role	Special	Role	Special	
Outdoor play	1	Natural connection	Own-Grow-Divest (land mgmt)	
Walking		Healing place	Cures - disease, gym actions, vitamin D	
Energy		Eat seasonally	Local food production	
Sports		H&W	Gren spaces are natural crime deterrents	
Biking		Gardening	Love of flowers	
Camping		Freedom	Mental balance	
Art		Biodiversity	Enjoyment	
Exercise		Color	Peace of mind	
Pools		Beautification		
ss of cultural connections		Fresh air/Breathe		







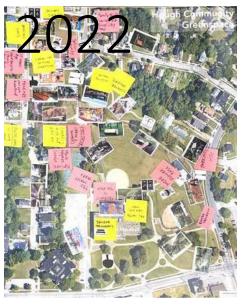




Western Reserve Land Conservancy City Architecture | Andrew Sargeant

COMMUNITY DISCUSSIONS





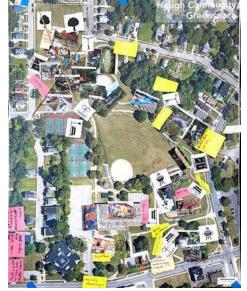













CORNELL UNIVERSITY | DESIGN STUDIES



COMMUNITY OPEN HOUSES





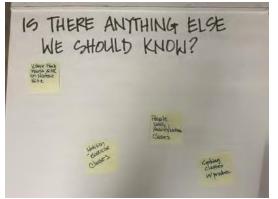








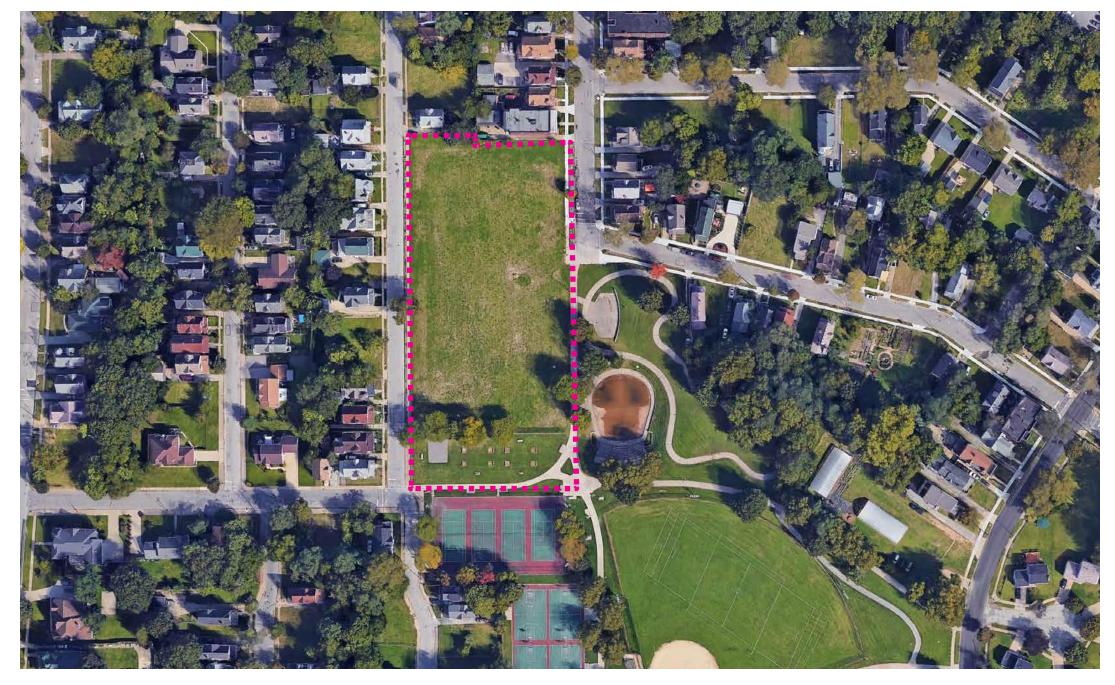




















Hough Community Green Space | Topography Influences


Western Reserve Land Conservancy City Architecture | Andrew Sargeant











Hough Community Green Space | Views

Western Reserve Land Conservancy
City Architecture | Andrew Sargeant











Western Reserve Land Conservancy City Architecture | Andrew Sargeant











Western Reserve Land Conservancy City Architecture | Andrew Sargeant

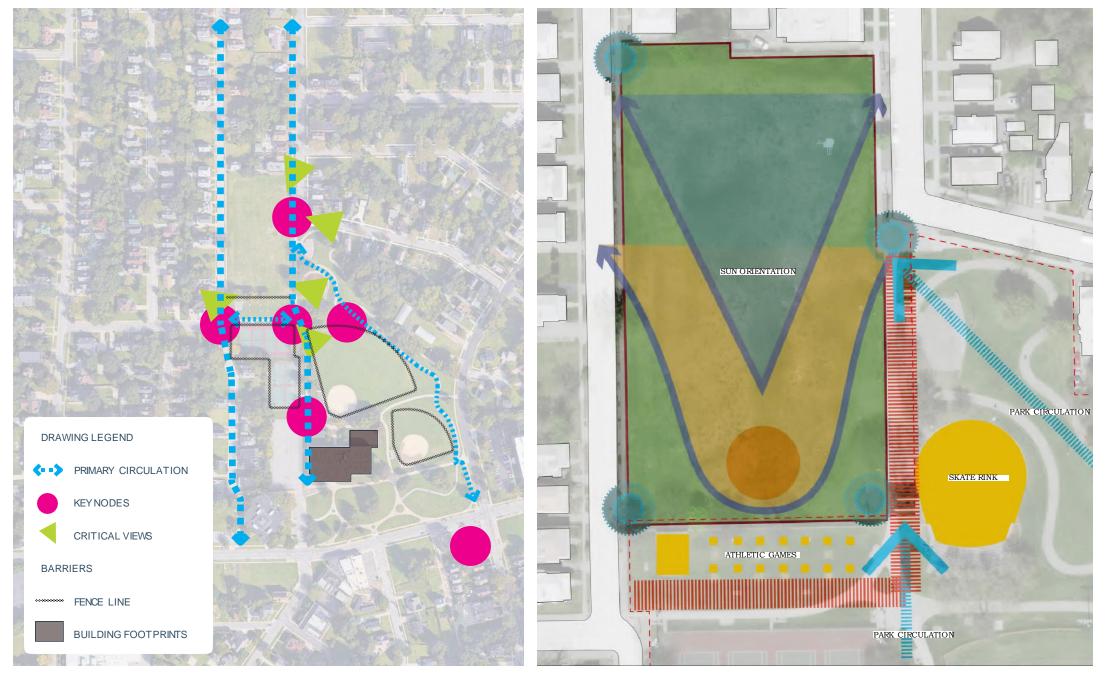


Hough Community Green Space | Recreational Amenities

Western Reserve Land Conservancy City Architecture | Andrew Sargeant








Hough Community Green Space | Existing Conditions | Overall Images







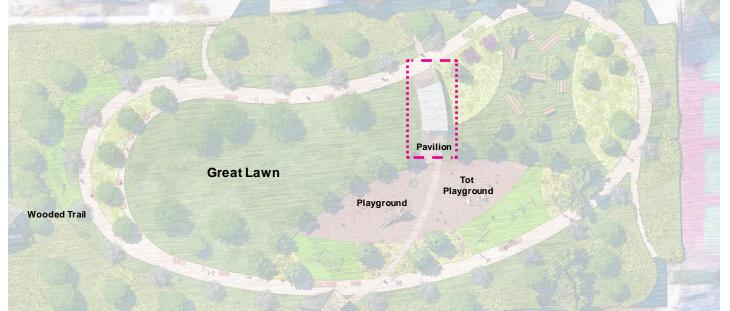
LAWN EVERGREEN SHRUB BORD GROUNDCOVER MIX WOODLAND UNDERSTORY

Scallywag Holly

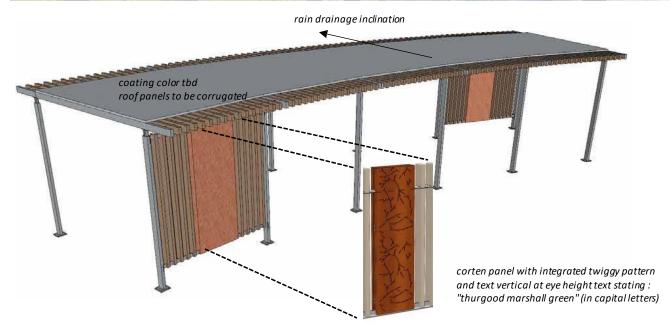
Sea Green Juniper

Leatherleaf Mahonia

Chestnut Hill Cherry Laurel



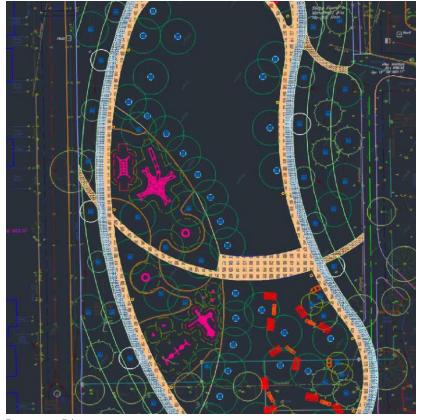







Pavilion Example Images | Streetlife

Pavilion Custom Design



Pavement Diagram



Standard Sidewalk

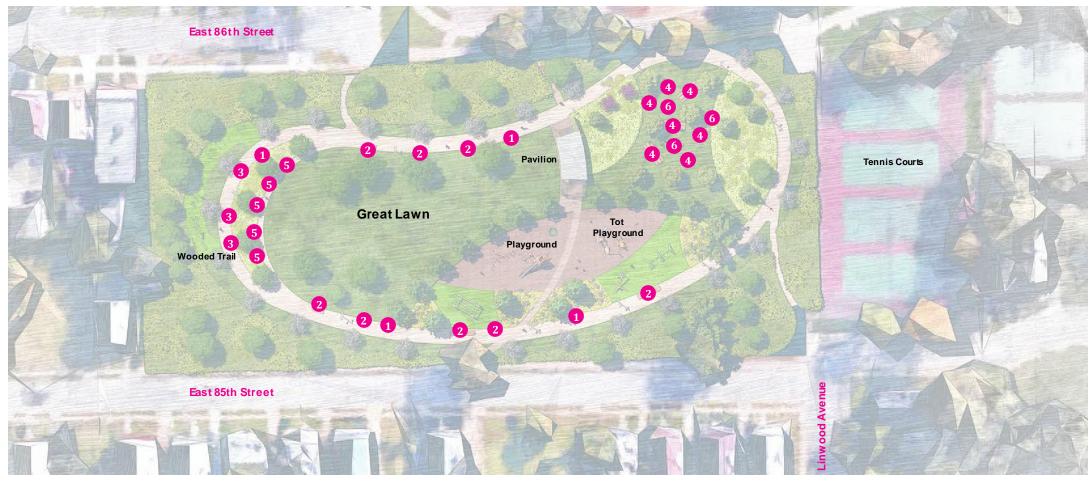
Exposed Aggregate Accent at Interior

Paving Surfaces





BLUE GREY 261 LEMON YELLOW 242 RESEDA GREEN 233 Playground Surface | Pro-Techs Perma Play



Streetlife Site Furniture



1 8' Backless Bench



2 Two-sided 8' Bench w/ Back 3 8' Bench with Back





4 Picnic Table



5 Chaise Lounge



6 BBQ Grill





































Toddler Play Area

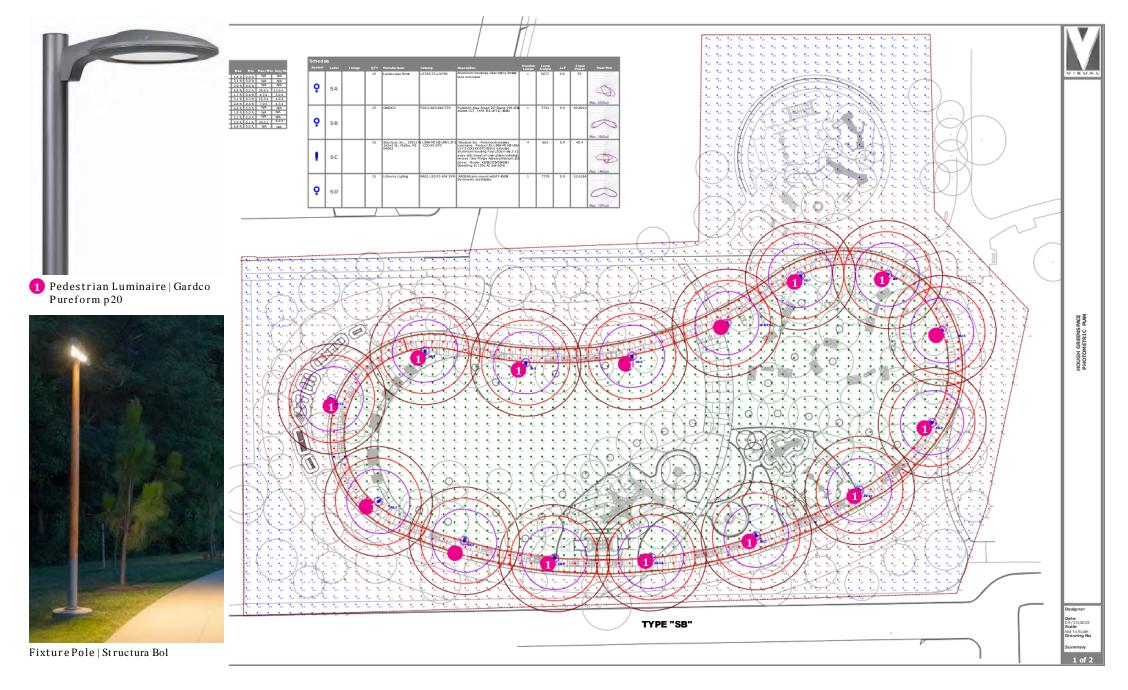
Hough Community Green Space | Play Equipment





FOLLOW THIS QR CODE

THURGOOD MARSHALL GREEN EXERCISE & LOUNGE AREAS





Cleveland City Planning Commission

East Design Review



East Design Review

January 5, 2024



EAST2023-032 - Carnegie Food Hub Signage: Seeking Final Approval

Project Address: 3915 Carnegie Avenue

Project Representative: Jim Briola, North Coast Sign and Light

Ward 5- Councilmember Starr

SPA: Central

PROJECT SCHEDULE				
Г	SIGN TYPE/ DESCRIPTION:	QTY.:	PG.	
A.	SLIDABLE ALUMINUM FRAME WITH 3M VINYL GRAPHIC CUT OUT LETTERS / LOGO	THREE (3)	2	
B.	ALUMINUM LIGHT BOX WITH WHITE ACRYLIC PLASTIC FACE / DOUBLE SIDED	ONE (1)	3	

PROJECT:

CARNEGIE FOOD HUB

3915 Carnegie Ave, Cleveland OH

S		

- 650	VICINITY		PRESIDENT AND S
Berner Tragerier Bear Berner Tragerier Berner Berne	Prospect Ave E Prospect Ave E	Prisippect AVE E Movement of this treatment of the court	School Charles or School Charl
prospect Are E. Pripage.	Marsoff Culture 🗘		No.
Cools Chargerina Carlines Repair	P Sharmon Look 6 CASTLE tripl School	3915 Carnegie A Cleveland OH	ve,
-86		Q Community A Matthe	-
Salaria Madapatrial Q	Corregue Food multi 🖗 🝙	(44)	
and the same of th		Curregin Av	c Carregle Ree
	But the lay	Causdia you	
	Chuadia yua		Q no Security
Carregia Ave Carregis Ave	Q Mad Cur Reserve		
10 0s	hy I balliant from the Controller of Control		
9	Considerts Y	6 50 5 5 5 5 5 5 5 5 5 5 5 5 5 5 5 5 5 5	1
Fred Q		Si Q Gereland Pile Malain Machanic	-



REVISION
DB NOTES

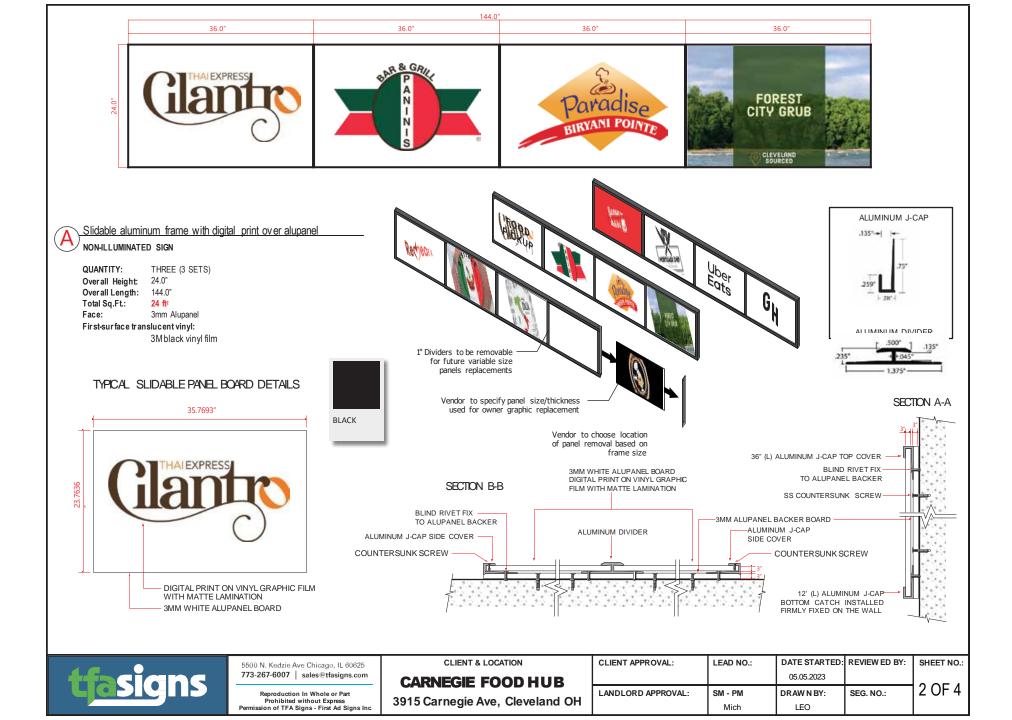
REV. DATE 00 00/00/2023

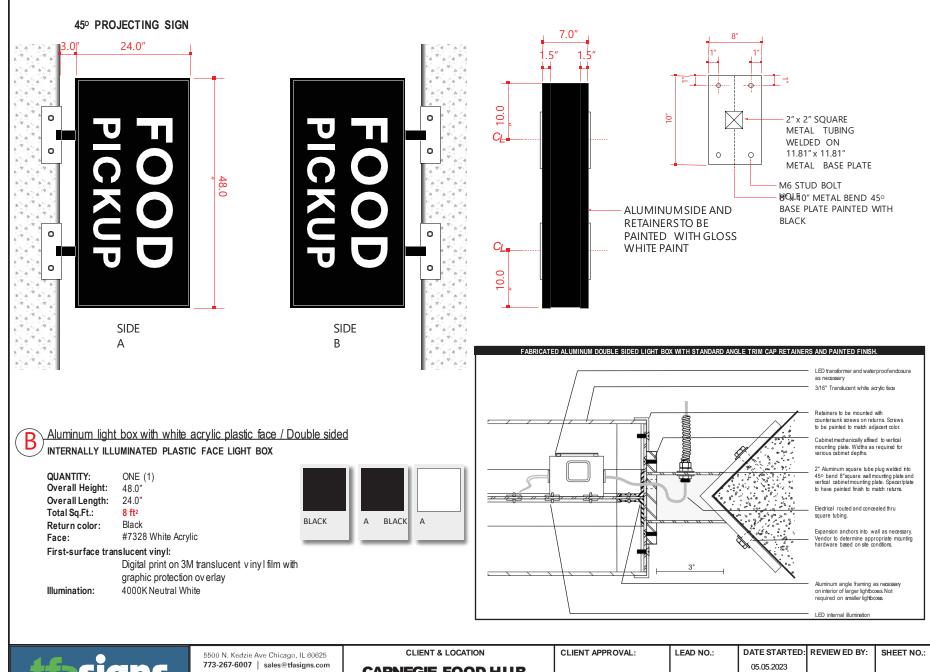
> 5500 N. Kedzie Ave Chicago, IL 60625 773-267-6007 | sales@tfasigns.com

> Reproduction In Whole or Part Prohibited without Express Permission of TFA Signs - First Ad Signs Inc.

CARNEGIE FOOD HUB
3915 Carnegie Ave, Cleveland OH

CLIENT APPROVAL:	LEAD NO.:	DATE STARTED:	REVIEW ED BY:	SHEET NO.:
		05.05.2023		
LANDLORD APPROVAL:	SM - PM	DRAW N BY:	SEG. NO.:	1 OF 4
	Mich	LEO		

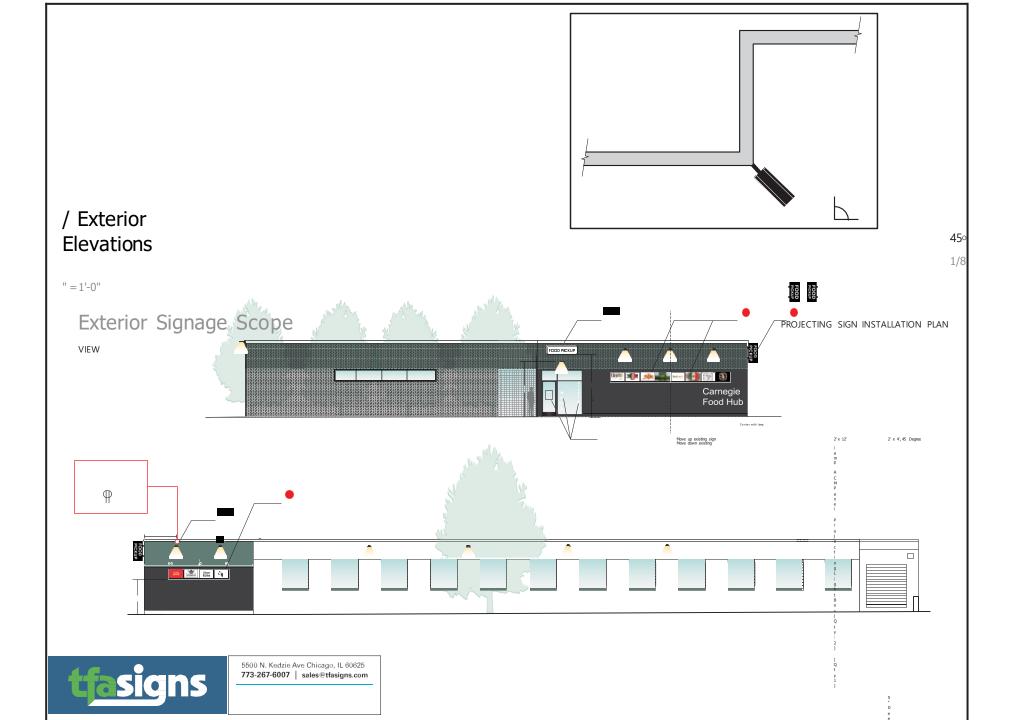






Reproduction In Whole or Part Prohibited without Express Permission of TFA Signs - First Ad Signs Inc. **CARNEGIE FOOD HUB** 3915 Carnegie Ave, Cleveland OH

CLIENT APPROVAL:	LEAD NO.:	DATE STARTED:	REVIEW ED BY:	SHEET NO.:
		05.05.2023		
LANDLORD APPROVAL:	SM - PM	DRAW N BY:	SEG. NO.:	3 OF 4
	Mich	LEO		













5500 N. Kedzie Ave Chicago, IL 60625 773-267-6007 | sales@tfasigns.com

Reproduction In Whole or Palt Prohibited without Express Permission of TFA Signs - First Ad Signs Inc. CLIENT & LOCATION

CARNEGIE FOOD HUB

3915 Carnegie Ave, Cleveland OH

CLIENT APPROVAL:	LEAD NO.:	DATE STARTED:	REVIEW ED BY:	SHEET NO.:
		05.05.2023		
LANDLORD APPROVAL:	SM - PM	DRAW N BY:	SEG. NO.:	5 OF 5
	Mich	LEO		

Cleveland City Planning Commission

Downtown | Flats Design Review



Downtown | Flats Design Review

January 5, 2024



DF2023-069 – 5 Iron Golf Blade Sign: Seeking Final Approval

Project Address: 1101 Euclid Avenue

Project Representative: Mark Bailin, Diamond Signs & Graphic


Ward 3- Councilmember McCormack


SPA: Downtown

Five Iron Golf – 1101 Euclid Avenue

Cleveland Downtown/Flats Review









Proposal

Proposing Business ID Projecting Sign

<u>Purpose</u>

Branding & Identification







Why City Planning Commission?

- §350.16 gives City Planning Commission the jurisdiction to vary the Sign Code to either more strict or less strict regulations than what §350 requires based on a specific set of criteria: (Administrative approval does not apply)
 - **Design Compatibility**: may vary only if such variation will result in signage which is better suited to the design of the subject property or nearby properties of architectural or historic significance
 - Design Guidelines: any variation from regulations shall be approved only in accordance with applicable design guidelines adopted by CPC & City Council
 - Minimum Variation: Any variation shall be the MINIMUM necessary to ensure design compatibility



Projecting Business Identification Sign

- **Business Sign:** An identification sign which may also display such detailed information about the operation of the business as brand names of goods or services offered on the premises, prices or special "sale" information, forms of payment accepted, hours of operation, telephone number and so forth
- Identification Sign: A sign identifying or naming of business, building, use, etc.
- **Projecting Sign:** A sign erected on the outside wall of a building and projecting out at an angle therefrom.



Variances Required



Business Identification projecting sign for a single business is permitted 12 sf:

- Proposing 19 sf Business ID Projecting Sign
- Variance needed for 7 sf

Previously Approved business identification wall/window signs:

- 31 sf channel letters
- 333 sf Business Identification Window Signage (47 sf Variance Given)

Considerations

- Does this result in signage that is better suited to the design of the subject property or nearby properties?
 (Design Compatibility)
- Does this result in signage that follows CPC's standard of approved design guidelines?

Are these variances the *minimum necessary* **to ensure design compatibility with surrounding properties**

and residential neighbors?





Downtown | Flats Design Review

January 5, 2024



DF2023-060 - Building Renovation: Seeking Final Approval

Project Address: 1330 Old River Road

Project Representative: Rick Benos, The Arcus Group

Ward 3- Councilmember McCormack

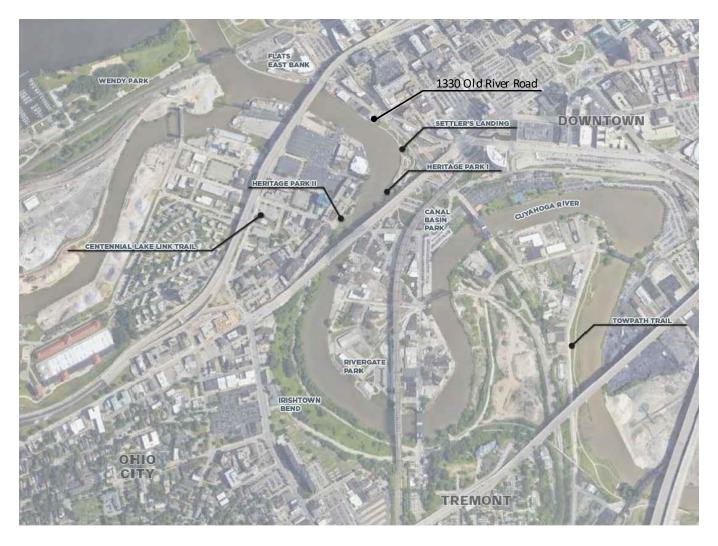
SPA: Downtown

Proposed New Residence

1330 Old River Road Cleveland, Ohio







Site Location Map



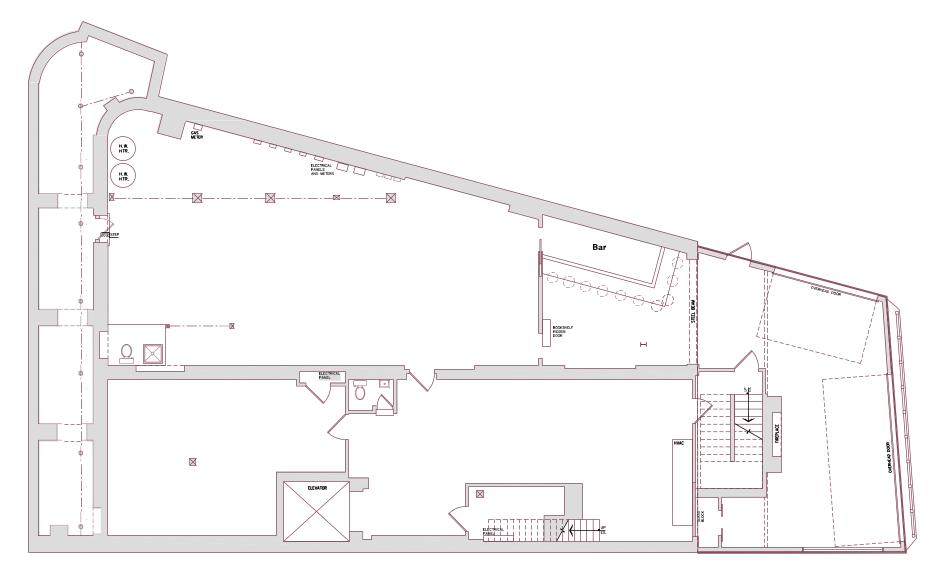
RENDERING: NOT TO SCALE

SD-1



<u>Site Context Plan</u>



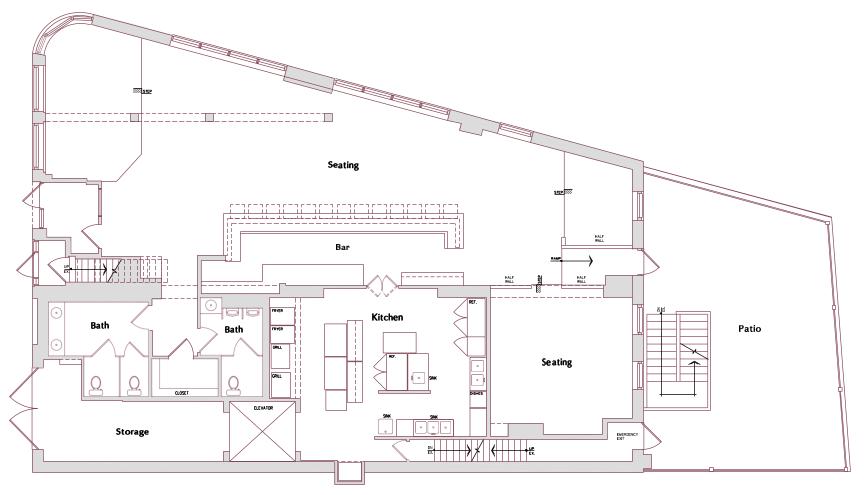












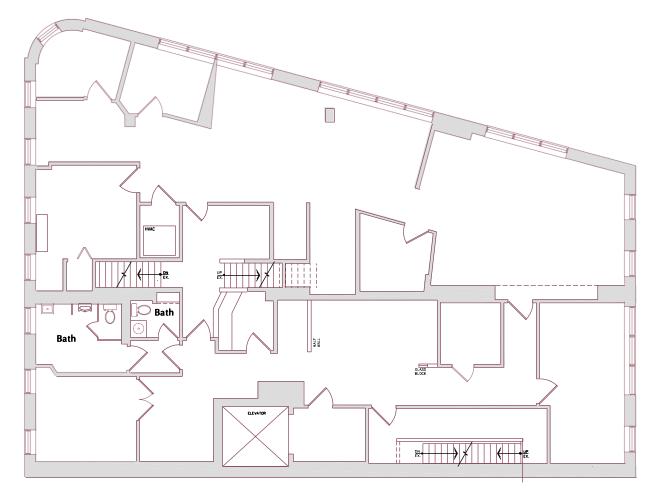




24"X36" SHEET: SCALE 1/4"=1"-0" 12"X18" SHEET: SCALE 1/8"=1"-0" DO WNTOWN/FLATS DESIGN REVIEW COMMITTIEE (FINAL SUBMISSION)





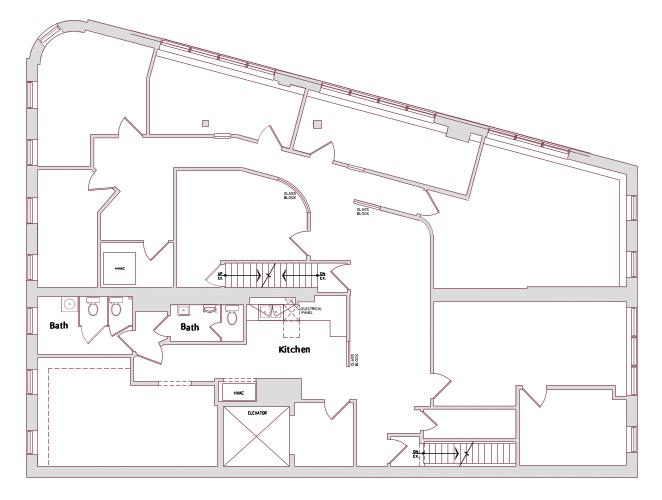








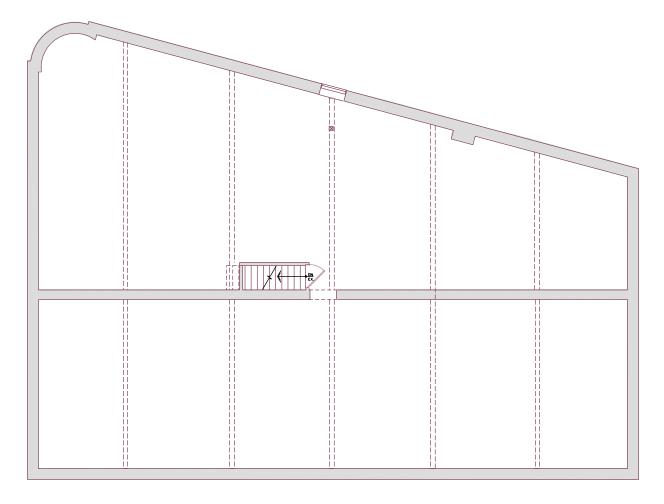






















ENST. BASKUNT

Old River Road Elevation

Front Elevation 24'X36" SHEET: SCALE 1/4"=1"-0" 12"X18" SHEET: SCALE 1/8"=1"-0"







The Arcus Group, Inc.

1330OLD RIVER ROAD

11.30.2023





River Elevation

West Elevation



11.30.2023

1/4"=1'-0" 12"X18" SHEET: SCALE 1/8"=1'-


DO WNTOWN/FLATS DESIGN REVIEW COMMITTEE (FINAL SUBMISSION)
13300LD RIVER ROAD











Existing Streetscape











Existing Streetscape







Existing Streetscape







Existing Riverfront





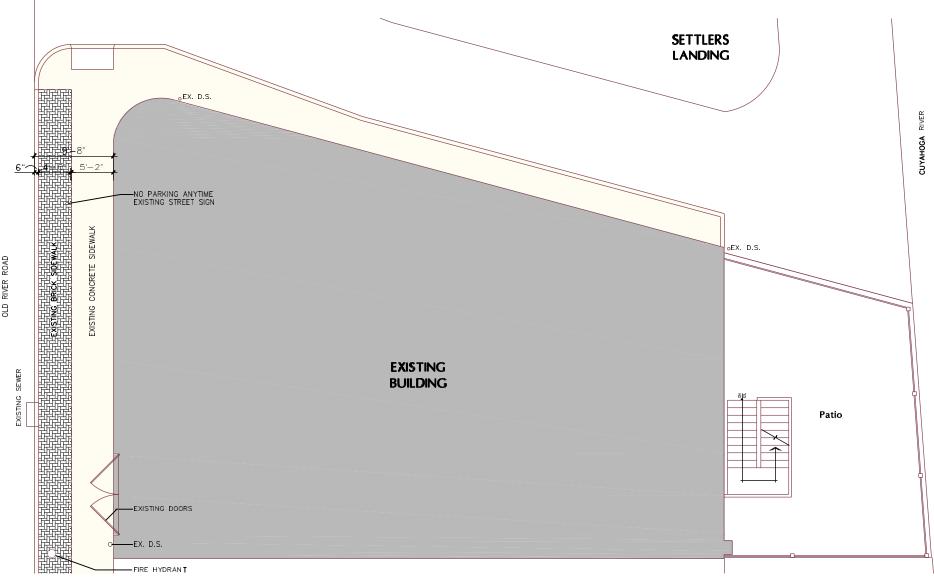




Existing Riverfront-(North)









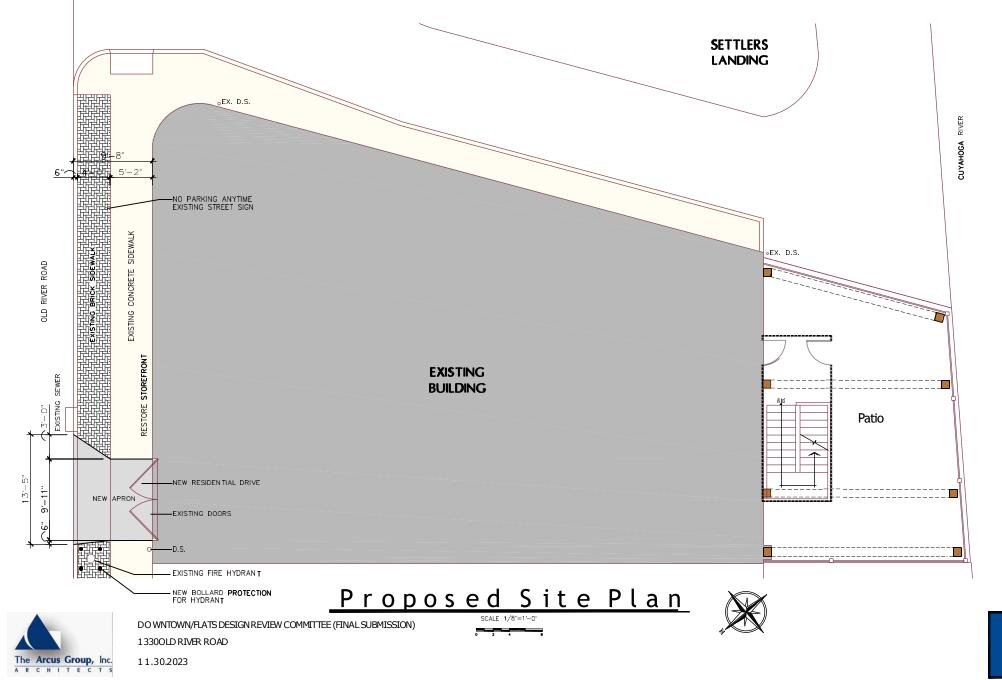


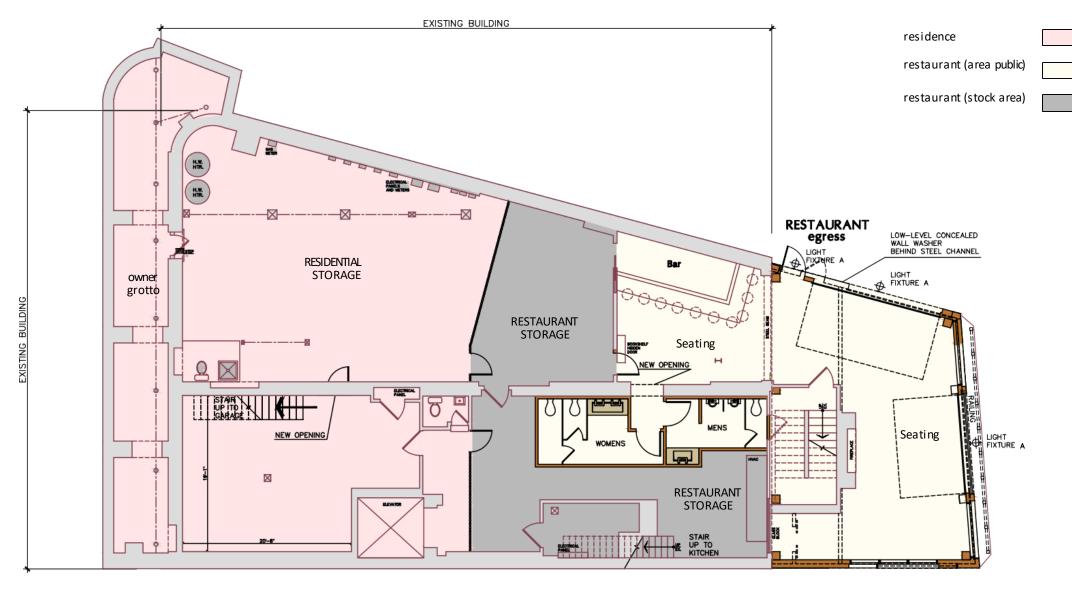
DO WNTOWN/FLATS DESIGN REVIEW COMMITTEE (FINAL SUBMISSION)

13300LD RIVER ROAD

11.30.2023









11.30.2023

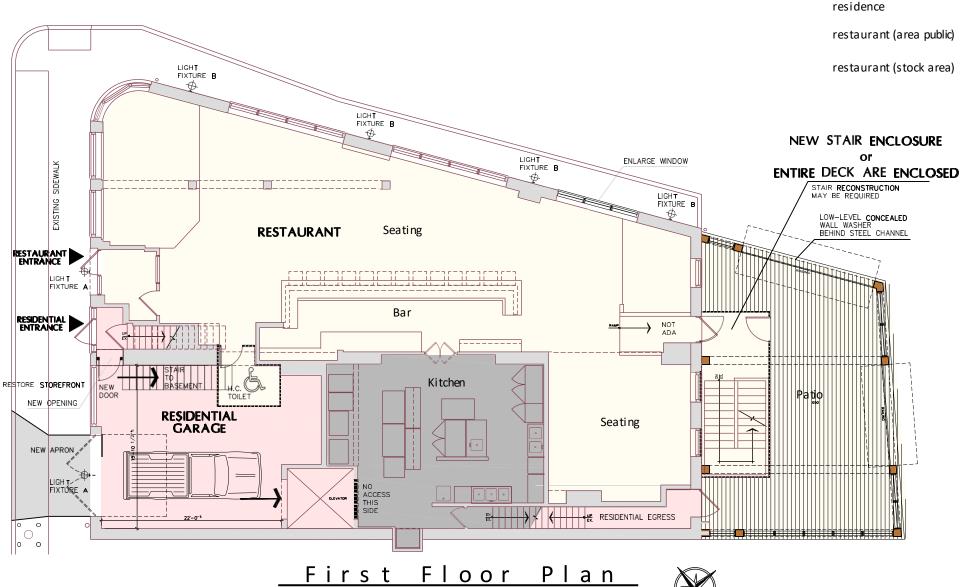


DO WNTOWN/FLATS DESIGN REVIEW COMMITTEE (FINAL SUBMISSION) SHEET: SCALE $1/4^{\circ}=1^{\circ}-0^{\circ}$ 12"X18" SHEET: SCALE 1/8"=1'-0" 13300LD RIVER ROAD

LOWER LEVEL FLOOR PLAN 4,900 G.S.F. (650 G.S.F. GROTTO - INCLUDED)

TENANT STORAGE 700 N.S.F. ±
TENANT AREA INCLUDING TOILET ROOMS 1,400 N.S.F. ±







ROAD

OLD RIVER

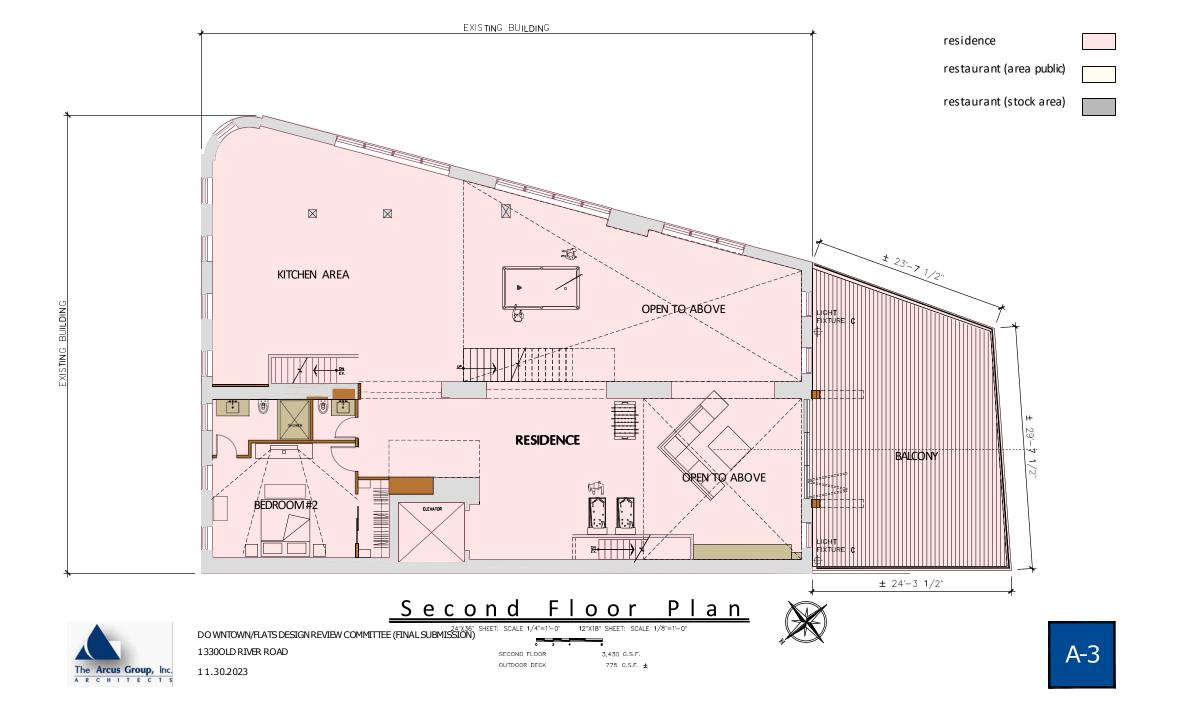
DO WNTOWN/FLATS DESIGN REVIEW COMMITTEE (FINAL SUBMISSION)

13300LD RIVER ROAD

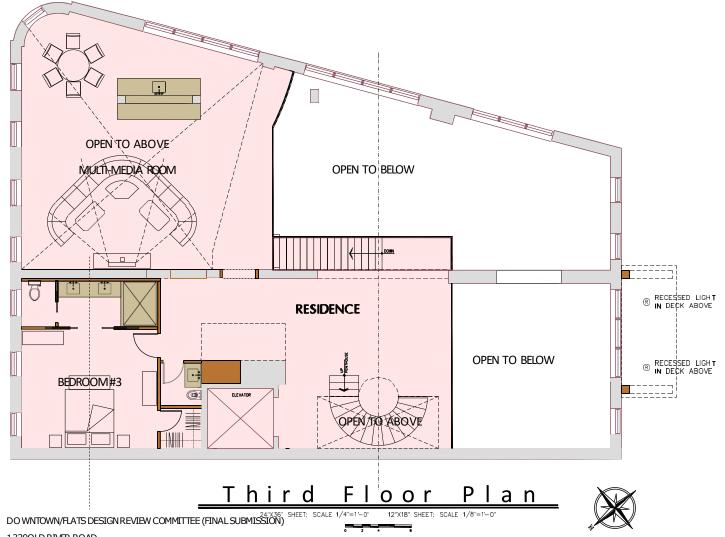
FIRST FLOOR 3,450 G.S.F.
0UTDOOR PATIO 740 G.S.F.
11.30.2023

TENANT AREA INCLUDING DECK 3,265 N.S.F. ±
RESIDENTIAL 625 N.S.F. ±





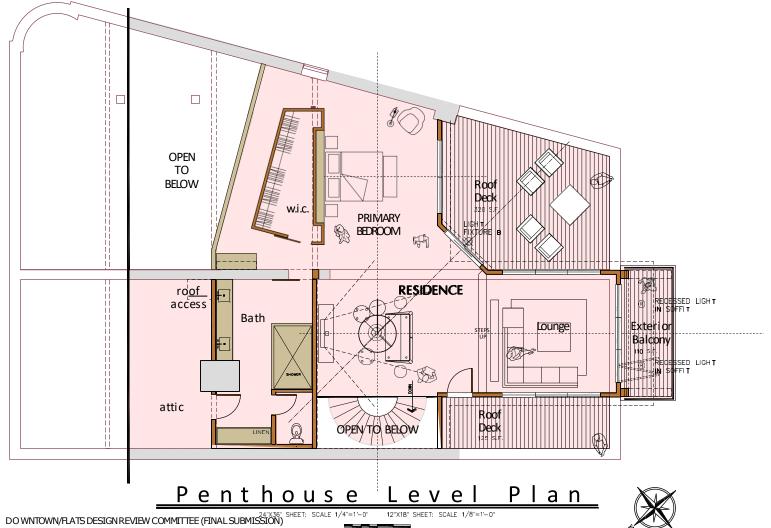
residence restaurant (area public) restaurant (stock area)





A-4

residence restaurant (area public) restaurant (stock area)





13300LD RIVER ROAD



<u>Street View</u>





South Park Elevation





<u>Parkside View</u>





<u> Aerial View</u>






Riverfront View





<u>Riverfront View</u>






Exterior Balcony

1296 Old River

1250 Old River



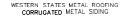




Existing

Renovated





Product Data

Rib Height: 7/8*

Material Type: 7/8" Corrugated Rib Distance (Pitch): 2.67° Pitch

Available Gauges: A606-4 (aka Corten): 20, 22

Bare Cold Rolled: 22, 24, 26

Fasteners: Exposed

Panel Length: 1' to 52'

A606-4 (aka Corten): 39" Bare Cold Rolled: 37"

Coverage Area (Roof):

Coverage Area (Wall):

A606-4 (aka Corten): 37 Bare Cold Rolled: 34.67°

A605-4 (aka Corten): 34.67° Bare Cold Rolled: 32"

Roof Slope: 3/12

A606-4 (aka Corten) or Bare Cold Rolled

Dimensions

naturally.

DOWNLOAD DIMENSIONS &

Panels do not come pre-rusted. Here's an

example of how the material may weather

Installation over a solid substrate

. Use a high temperature roofing

nainted brown screw head

a roofing application.

. Use stainless steel screws with a

Bead mastic on the overlap if used for

WESTERN STATES METAL ROOFING RUSTWALL SIDING

Product Data Material Type:

Available Panel Widths: Standard: 12",14",16",18", and 20"

Request: 12"-20" Wide

A606-4 (aka Corten®): 22

fascia, or linear applications.

Elevate Double Hung

The Elevate® Double Hung window offers traditional style with superior strength. Tilt the sashes in or remove for easy cleaning. Style

meets durability with a low-maintenance

· Wood interior and fiberglass exterior

Low-profile, easy-to-operate locking

• Fits openings up to 4.5' wide by 7' high

Ultrex® fiberglass exterior and warm wood

Panel Length: 1' to 45'

A606-4 (aka Corten®), or Bare Cold Rolled

Concealed fastener system for wall, soffit,

Bare Cold Rolled: 22, 24

Available Gauges:

Rib Height: 1"

Dimensions

DOWNLOAD DIMENSIONS &

Panels do not come pre-rusted. Here's an

example of how the material may weather

Installation over a solid substrate

· Horizontal or vertical installation

Use a high temperature roofing

. Use stainless steel screws with a

painted brown screw head.

a roofing application.

Bead mastic on the overlap if used for

WESTERN STATES METAL ROOFING CORTEN CLAD STRUCTURAL STEEL

Corten Components

WF4 4" LED Switchable White **Color Temperature**

IC/Non-IC New Construction/Remodel

Wafer LED Recessed Downlight











Material

1-Medium Medium (E26) # Bulbs Bulbs Base

Black

Shins-in: 2-4 Weeks

Light Direction Direct/Indirect

24", 36"

2x10 Watt

ALCON LIGHTING

11234-RGBW











Finish & Material

GA - Galvanized PBK - Powder Coated Black PBZ - Powder Coated Bronze

Glass/Shade

Wattage

Watts per Bulb Voltage Bulbs Included

MILLENIUM LIGHTING

11234-RGBW

Wet-Location Rated

2951 PBK

LIGHT FIXTURE A

LIGHT FIXTURE B

MARVIN WINDOWS ELEVATE SERIES COLOR: GUNMETAL

BENJAMIN MOORE PAINT COLOR: BLACK IRON

FOR TRIM

OR

SHERWIN WILLIAMS PAINT

COLOR: IRON ORE

· Insert replacement option available to fit seamlessly into existing window openings

Materials Cut Sheet

The Arcus Group, Inc. ARCHITECTS

DO WNTOWN/FLATS DESIGN REVIEW COMMITTEE (FINAL SUBMISSION)



Cleveland City Planning Commission

Mandatory Referrals



Mandatory Referrals

January 5, 2024



Ordinance No. xxx-2024 (Ward 3/Councilmember McCormack; Ward 10/Councilmember Hairston): Re: Shared Use Path along North Marginal from East

9th Street to East 55th Street.







CUY- North Marginal Road

Connector

Shared Use Path along North Marginal

(E. 9th to E. 55th St.)

City of Cleveland Planning Commission January 5, 2024





Existing Conditions



















Purpose & Need

Purpose & Need







- Downtown Connector and Lakefront Greenway Study, report dated December 2015
 - Sponsored by the St. Clair Superior, Campus District, and Warehouse District Community Development Corporations (CDCs)
 - Funded by the City of Cleveland Planning Commission and Northeast Ohio Areawide Coordinating Agency (NOACA) through a Transportation for Livable Communities (TLCI) grant
 - Preferred Alternative included construction of a Shared-Use Path along North Marginal Road from E. 9th Street to E. 55th Street
- 2021 Cuyahoga County, in conjunction with Cleveland Metroparks, advanced the project, renamed CUY-North Marginal Road Connector



CUY-North Marginal Rd Connector







• 2.7 mile Shared Use Path along North Marginal from E. 9th to E. 55th Streets







Stakeholder Engagement







- Stakeholder Outreach
 - DPC/Burke Lakefront Airport
 - Cleveland Public Power
 - Lakeside Yacht Club
 - Forest City Yacht Club
 - Sailing, Inc.
 - Shoreline Apartments
 - Cleveland Metroparks
 - City of Cleveland Traffic, E&C, Urban Forestry
 - Ohio Department of Transportation
 - Port of Cleveland
- Public Notification & Press Release / Property Notification Letters July 2023



Agency Roles







- Cuyahoga County Department of Public Works
 - Design and Construction Administration
- Cleveland Metroparks
 - Proposed Operations and Maintenance
- City of Cleveland
 - Right-of-Way



Right-of-Way Impacts







- Permanent Trail Improvements Constructed within North Marginal Road R/W
 - 2.7 mile-long, continuous shared-use path
 - North Marginal Road narrowed to 11' lanes
 - Portions of North Marginal Road shifted south
- New Street Lighting for western 1-mile of N. Marginal Rd.
- Temporary Easements for Reconfiguration of Curbs, Driveways, Parking Lots, and Fences







Project Schedule







Task / Dates	2021		2022			2023			2024				2025				2026					
	3Q	4Q	1Q	2Q	3Q	4Q	1Q	2Q	3Q	4Q	1Q	2Q	3Q	4Q	1Q	2Q	3Q	4Q	1Q	2Q	3Q	4Q
Conceptual Design																						
Survey/Due Diligence																						
Stakeholder Engagement																						
Conceptual Design																						
Develop Preferred Alternative																						
Preliminary Design (Stage 1 Plans)														0								
ODOT LPA Scoping Stage 1 Resolution					(6																	
NEPA Detailed Design																						
Final Design PS&E					F																	
Bidding and Award																						
NOACA Funding (SFY 2024)																						
Construction					3															2		
					13						8				1					1		



Cleveland City Planning Commission

Special Presentations



Special Presentation

January 5, 2024



Parks and Recreation Master Plan: Community Engagement Update Presenter: Jay Raushenbach, City of Cleveland

Cleveland Parks & Recreation Plan Planning Commission Update on Community December 15, 2023 Engagement





What is the Parks & Recreation Plan?

A comprehensive roadmap that outlines the vision, goals, and capital investment priorities for City of Cleveland parks and recreation centers for the next 15 years.

A successful plan will:

- Ensure a fair and equitable distribution of capital resources
- Provide a framework to **meet the needs** of all residents, community groups, and stakeholders
- Afford opportunities to improve the quality of parks and recreation centers

What is the Parks & Recreation Plan?

Component I – Community Needs Assessment

• Survey the community to understand the current and future priorities and preferences for their parks and recreation centers

Component II – Long Range Plan

• Establish the process and guidelines to fulfill the community needs assessment over the next 15 years

Component III – Strategic Plan

• Recommend the optimal implementation and funding strategies to realize the long range plan

Who's Working on the Plan

Core Team

Mayor's Office of Capital Projects

Jamie DeRosa - Director

Keshia Chambers - Assistant Director

Jay Rauschenbach - Manager, Parks & Recreation Planning

VACANT – Manager, Division of Architecture & Site Development

Jim McKnight – Section Chief, Site Development

Mark Duluk – Section Chief, Architecture

Michael Reder – Landscape Designer

Department of Public Works

John Laird - Assistant Director

Division of Recreation

Sam Gissentaner – Commissioner

Division of Parks Maintenance

Toi Porch - Interim Commissioner

City Planning

Adam Davenport – Manager, Neighborhood Planning

Youth & Family Success

Sonya Pryor-Jones — Chief

Additional Technical Advisors

City Planning

Parks Maintenance

Recreation

Office of Sustainability

Youth & Family Success

Steering Committee

City Planning

Cleveland Metroparks Cleveland Metropolitan School District

Mayor's Office of Capital Projects

Office of Sustainability

Trust for Public Land

Consultant Team

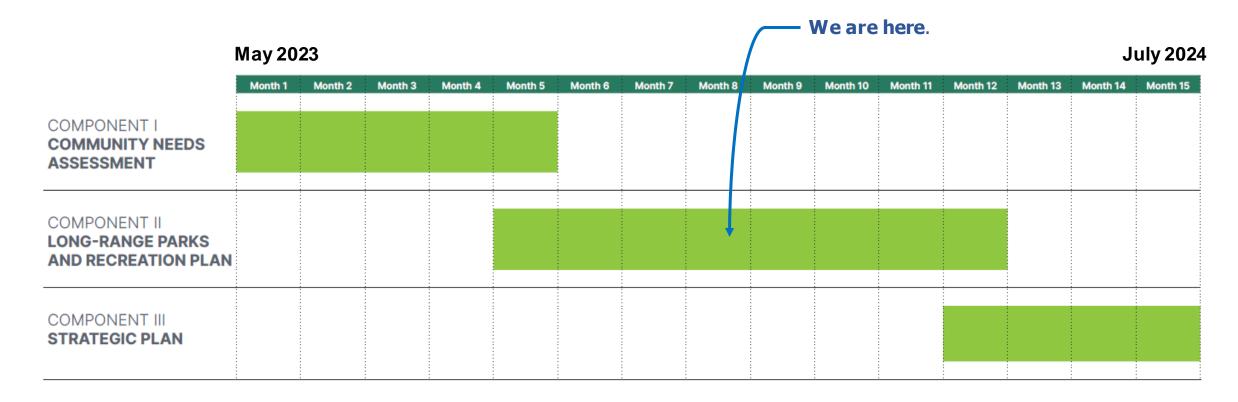
OLIN Planning & Landscape Architecture

LUCINDA R. SANDERS
Partner-in-Charge

ANDREW DOBSHINSKY
Parks Planning Associate
and Project Manager

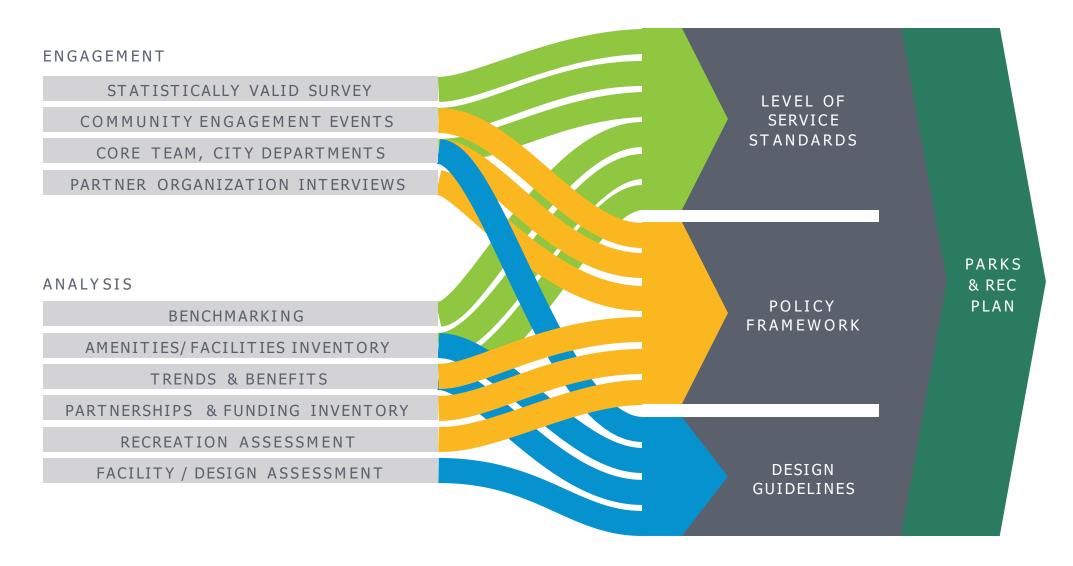
Planning & Design Collaborators Outreach & Engagement Collaborators **PROS** THIRDSPACE RHONDA DESIGN ETC CONSULTING ACTION LAB **EXPLORR CROWDER &** INSTITUTE **ASSOCIATES** Statistically Valid Racial Equity and Recreation, Youth Inclusion PR, Event Management, Engagement Survey Operations, Logistics Funding LARRY OHM **NEIGHBORHOOD IGGLOBAL** FOOTE WEANER CONNECTIONS SOLUTIONS **PRINTING ADVISORS** LANDSCAPE **Forest City** Neighborhood-Translation and Document ASSOCIATES Liaisons **Based Outreach** Printing Interpretation Landscape and Grants Maintenance

Timeline



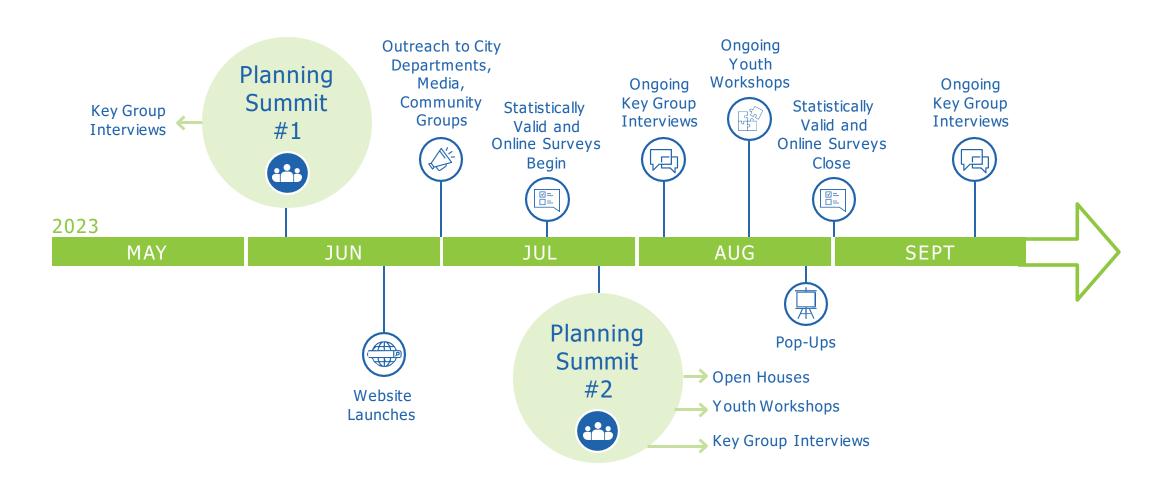
WHERE WE'RE HEADED

Process



COMMUNITY ENGAGEMENT

Engagement Timeline



COMMUNITY ENGAGEMENT

1,500+ Points of Engagement

Stakeholder Interviews Statistically Valid Survey Online Survey Open Houses Pop Ups Neighborhood Meeting Grants & Kits

Youth Workshops



CHE OUTDOOR

JULIA SET TRAILS
HIGHIG TRAILS
HIGHIG TRAILS
REAS/WILDIFE HABITAT
UNPROGRAMMED SPACES
LAYGROUNDS
OWNOTOWN PARES & PLAZES
OWNOTOWN PARES & PLAZES
OWNOTOWN PARES & PLAZES
UNTERPLAY FEATURES
TANGULAR SPORTS FELLOS
MOUNTAIN BIDE COURSES
KUSHELTERS PICHICL AREA
TENNIS COURTS
URTS (P. 19-BLL, DOCC)
MOUNTAIN BIDE COURSES
KUSHELTERS PICHICL AREA
MOUNTAIN BIDE COURSES
WINDHALL, DOCC)
MOUNTAIN BIDE COURSES
WINDHALL, DOCC)
MOUNTAIN BIDE COURSES
WINDHALL, DOCC)
MOUNTAIN BIDE PARIS
OTHER
TENNIS COURTS
OTHER
TOTHER

TOTHER

2.9%
OTHER
TOTHER
TOTHER

2.9%
OTHER
TOTHER
TOT











Ongoing

35+ entities interviewed

Complete

528 surveys received

Complete

555 surveys received

Complete

4 open houses 160+ attendees Complete

2 events 80 attendees

1 with TPL, 1 with Dept of Aging

Complete

11 meetings 68 community members Complete

2 at Camp Forbes 53 teens

> 1 with CMSD 10 teens

1 at Fred. Douglass 25 teens










































































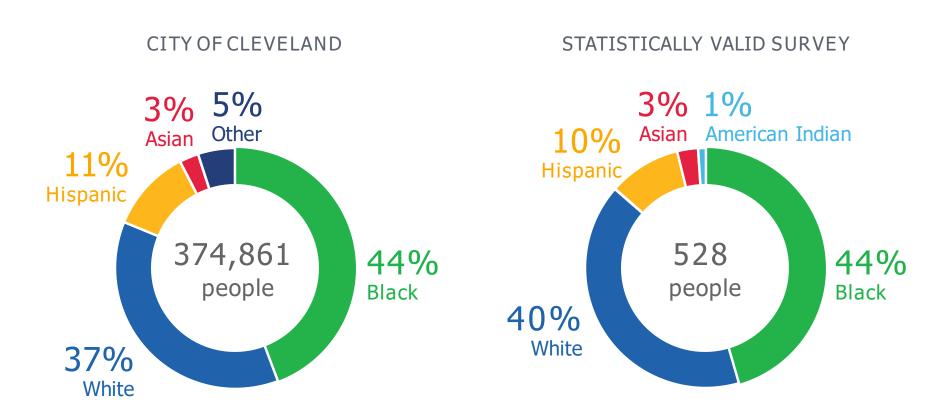




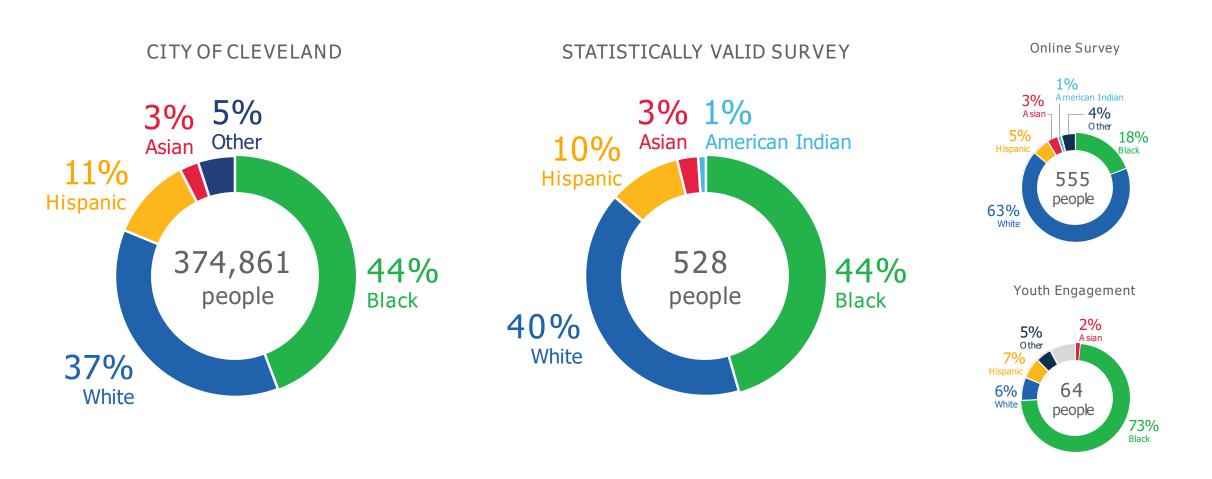




The demographic makeup of the statistically valid survey's respondents closely match that of the city.



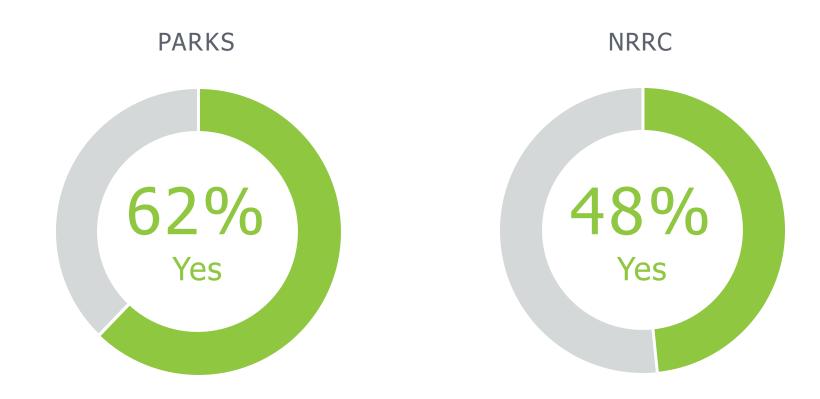
The demographic makeup of the statistically valid survey's respondents closely match that of the city.



The responses were also sorted into seven geographic planning regions.

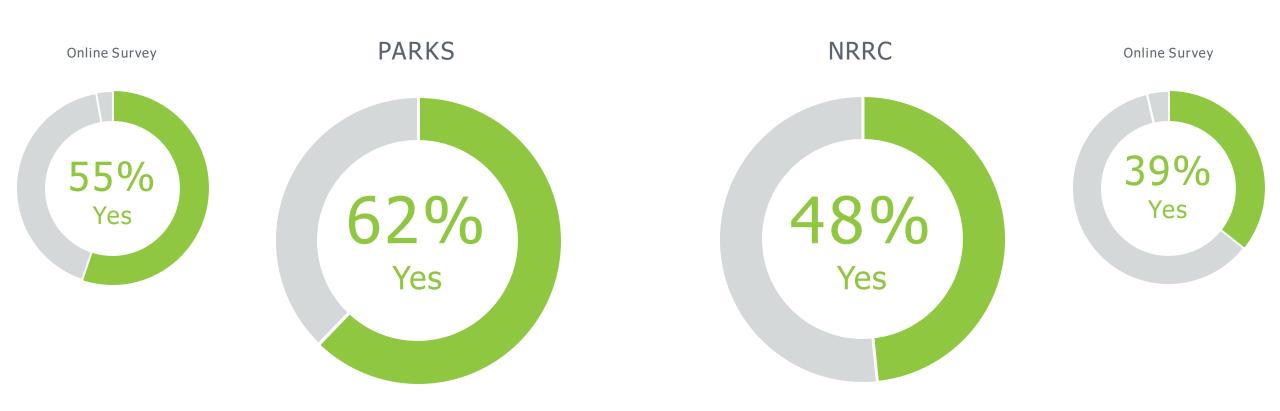


Close to 2/3 of respondents feel that there are enough parks within walking distance of their home, while less than 1/2 feel there are enough rec centers.



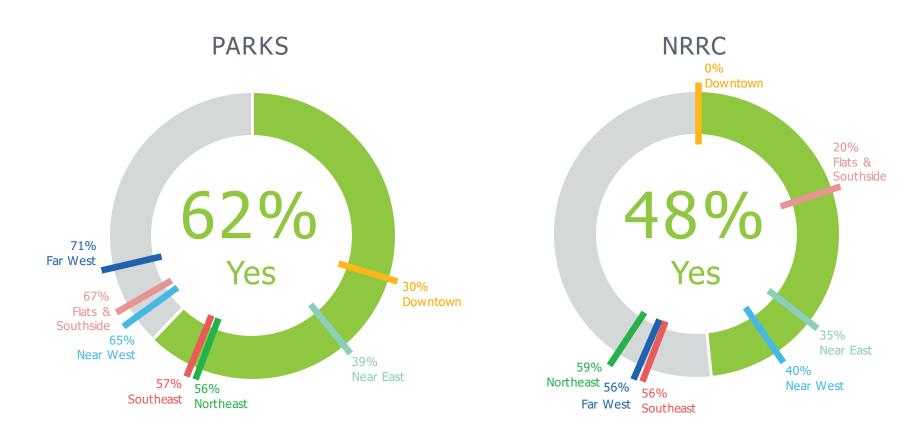
Do you feel there is a sufficient number of parks and recreation centers within walking distance of your residence?

Close to 2/3 of respondents feel that there are enough parks within walking distance of their home, while less than 1/2 feel there are enough rec centers.



Do you feel there is a sufficient number of parks and recreation centers within walking distance of your residence?

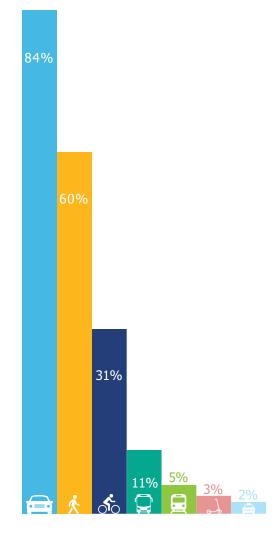
Close to 2/3 of respondents feel that there are enough parks within walking distance of their home, while less than 1/2 feel there are enough rec centers.



Do you feel there is a sufficient number of parks and recreation centers within walking distance of your residence?

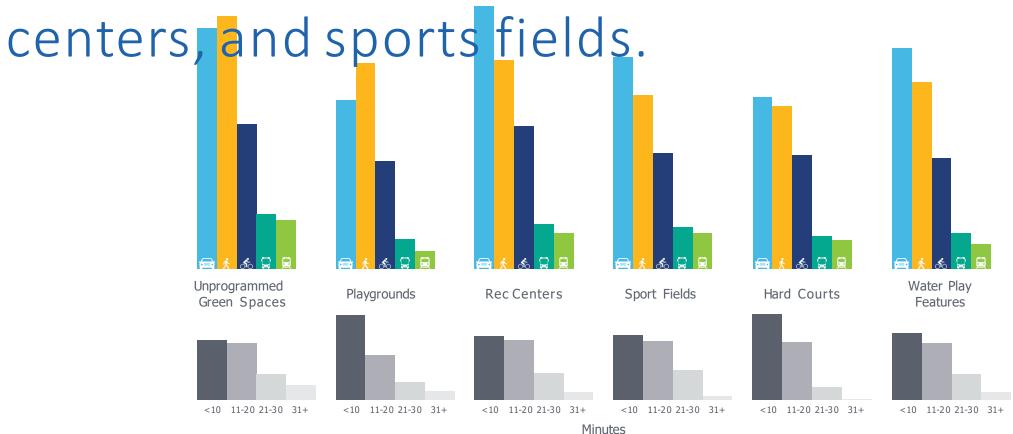
The majority of resondents typically travel to parks & rec centers by car, followed

by walking and biking.



Please CHECK ALL the ways you typically travel to the parks and recreation centers that you use.

methods and people are open to travelling further for unprogrammed green spaces, rec

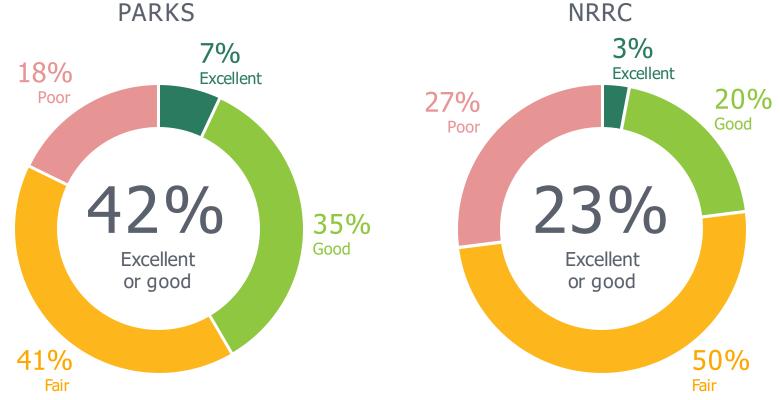


Please check ALL of the ways you would be willing to travel to the facilities listed and the MAXIMUM minutes you would be willing to travel to get there.

are in excellent or good condition. That number drops to less than 25% for rec centers.

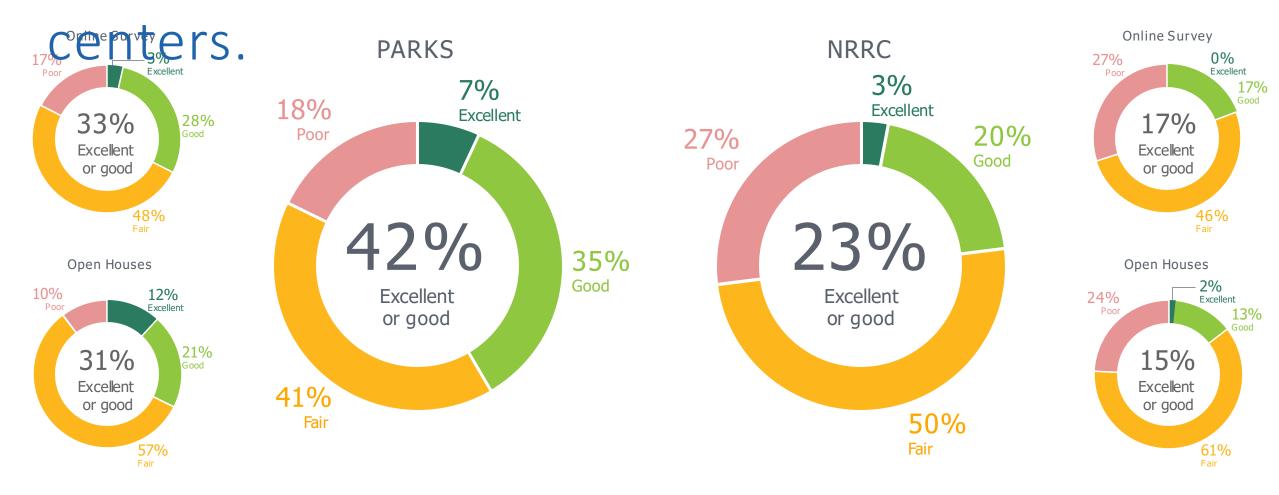
PARKS

NRRC



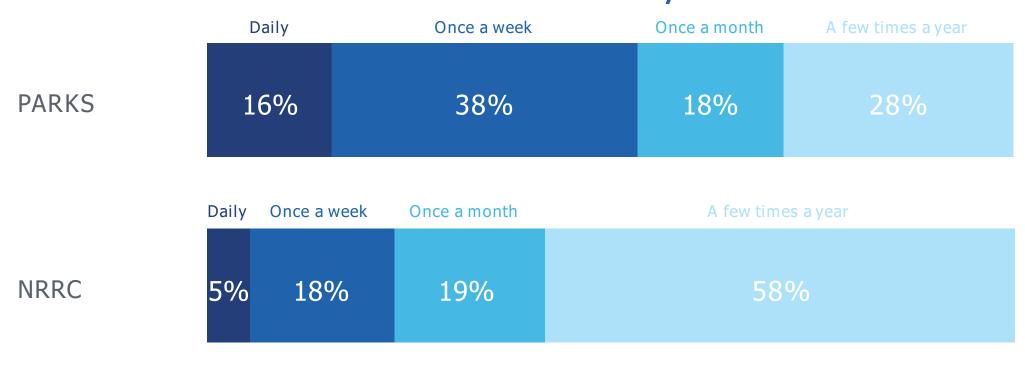
Overall, how would you rate the physical condition of City of Cleveland parks and Neighborhood Resource and Recreation Centers?

are in excellent or good condition. That number drops to less than 25% for rec



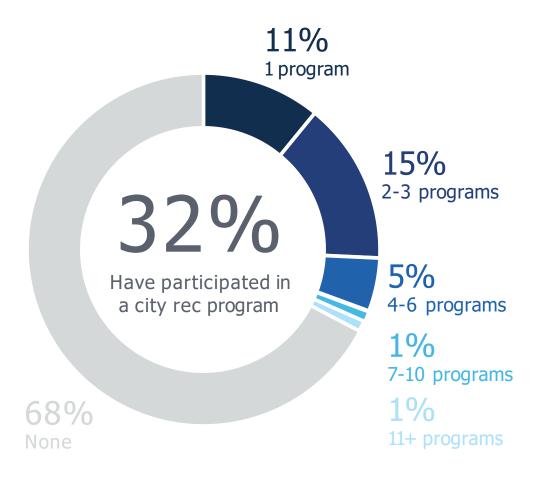
Overall, how would you rate the physical condition of City of Cleveland parks and Neighborhood Resource and Recreation Centers?

Over 50% of respondents visit a park at least once a week, however close to 60% only go to a rec center a few times a year.



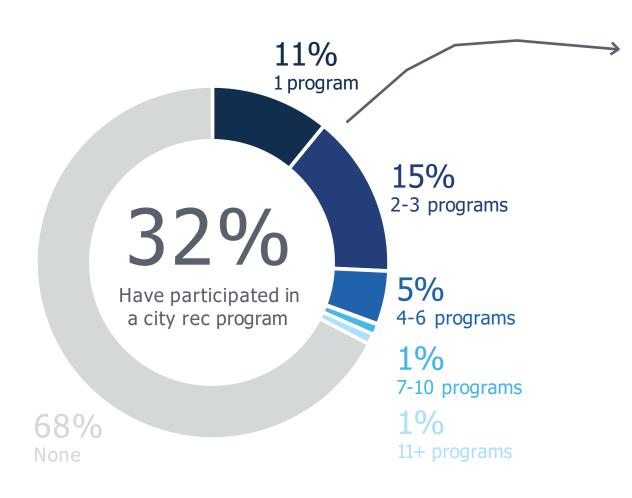
How often do you typically visit City of Cleveland parks and/or Neighborhood Resource and Recreation Centers?

1/3 of respondents have participated in a rec program in the past year.



Approximately how many different recreation programs offered by the City of Cleveland have you or members of your household participated in over the past 12 months?

Location and timing of programs are most important for respondents.



Of those that participated, the top three PRIMARY REASONS why they participated were...

1. Location of	the program facility	62%
----------------	----------------------	-----

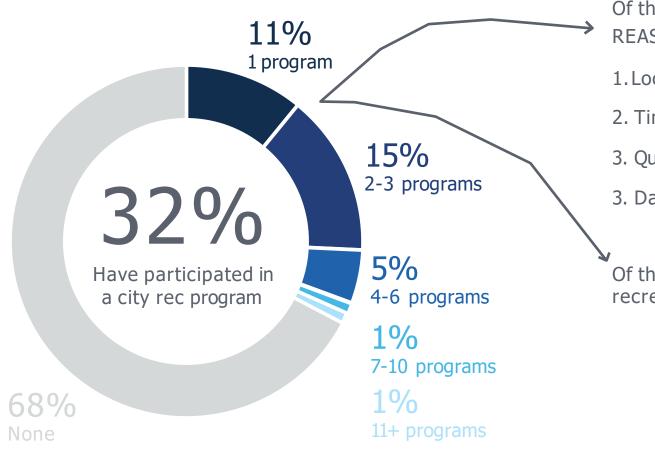
2.	Times	the	program	is	offered	49%
----	-------	-----	---------	----	---------	-----

3. Quality of the program
$$38\%$$

3. Dates the program is offered 38%

Which THREE of the items listed below are the PRIMARY REASONS why you or the other members of your household have participated in recreation programs offered by the City of Cleveland.

Close to 60% of respondents rated the quality of rec programs as excellent or good.



Of those that participated, the top three PRIMARY REASONS why they participated were . . .

1. Location	of the	program facility	62%
-------------	--------	------------------	-----

2. Times the program is offered 49%

3. Quality of the program 38%

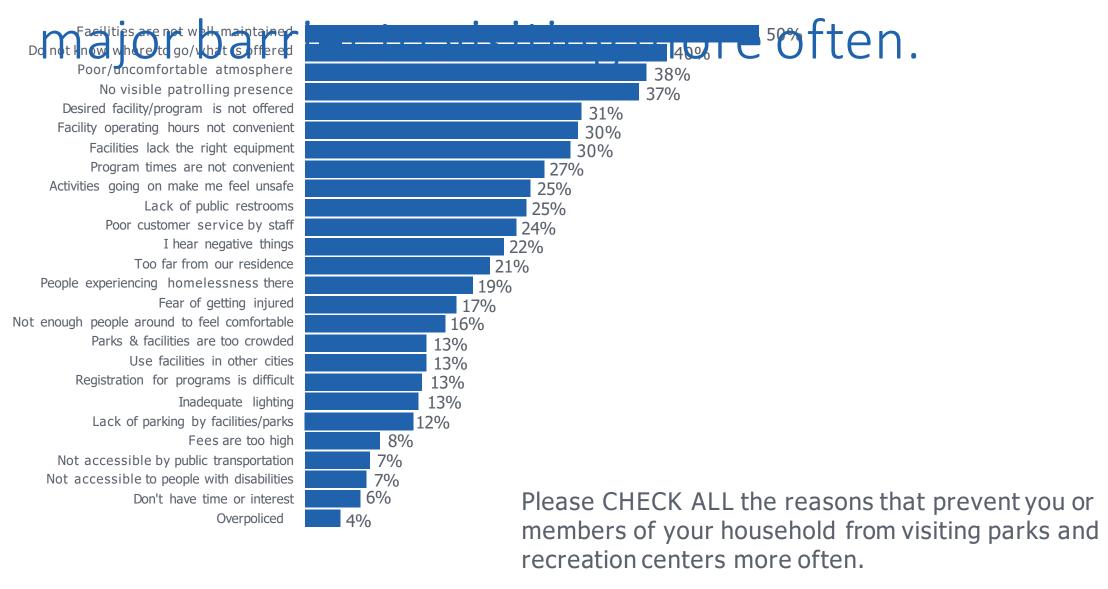
3. Dates the program is offered 38%

Of those that participated, the overall quality of the recreation programs they participated in were . . .

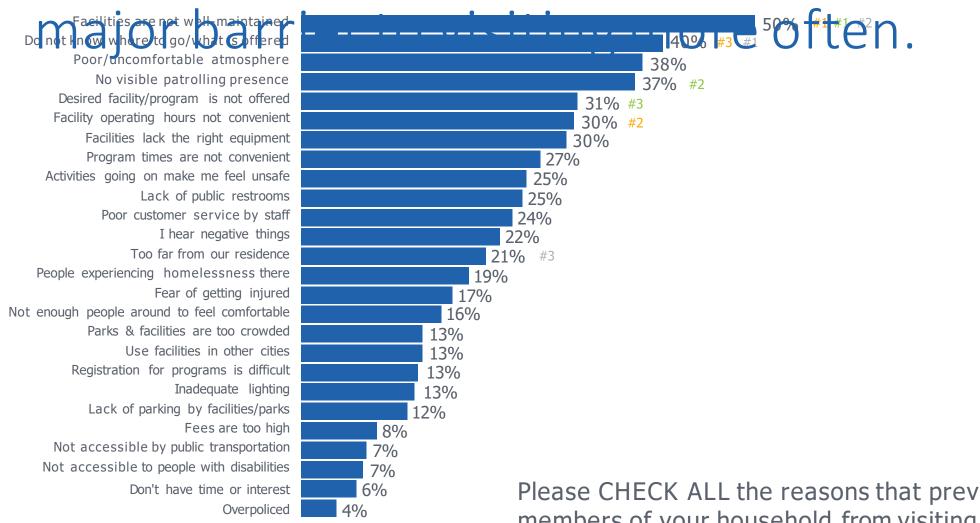


How would you rate the overall quality of the all the recreation programs you and the members of your household have participated in?

Facilities not being well maintained are a



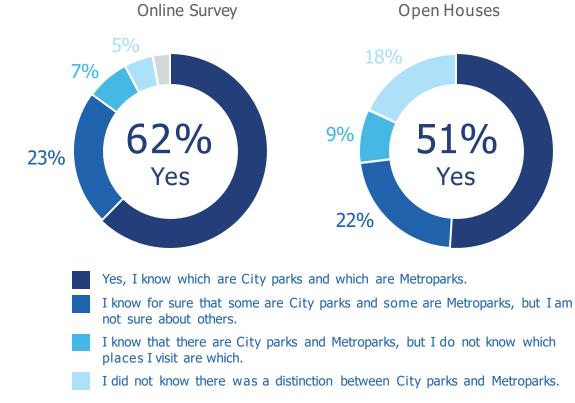
Facilities not being well maintained are a



Online Survey
Open House
Pop Up

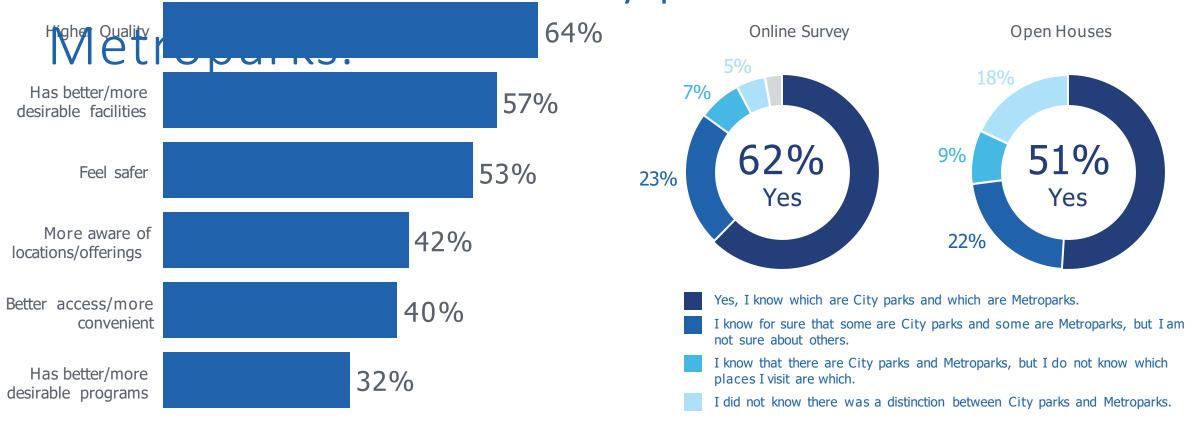
Please CHECK ALL the reasons that prevent you or members of your household from visiting parks and recreation centers more often. Majority of respondents know the difference between City parks and

Metroparks.



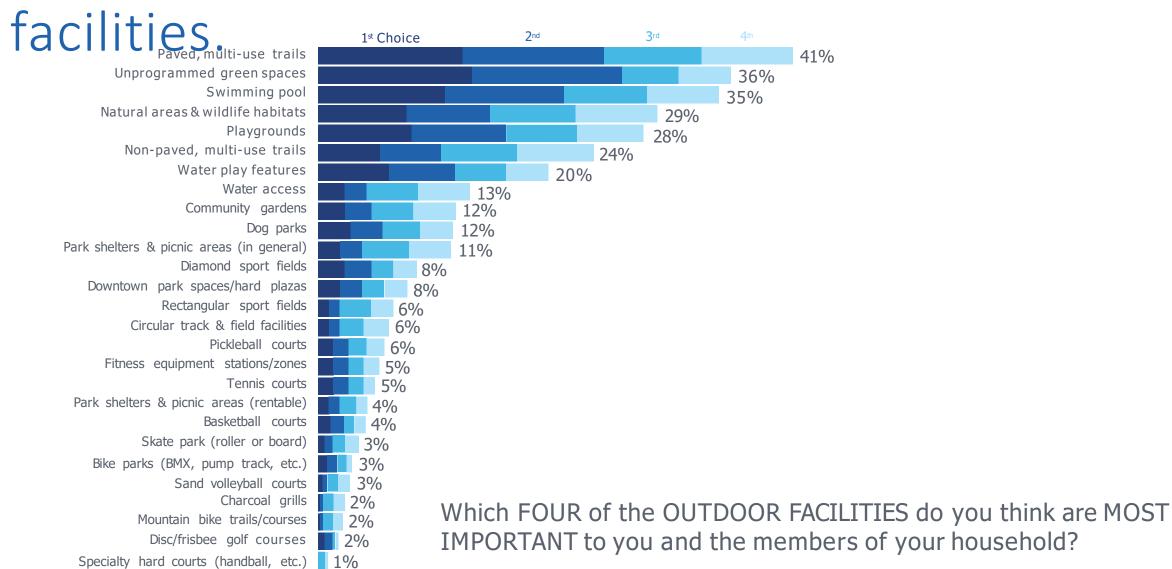
Of the places you visit, are you aware of which are City of Cleveland parks and which are Cleveland Metroparks?

Majority of respondents know the difference between City parks and



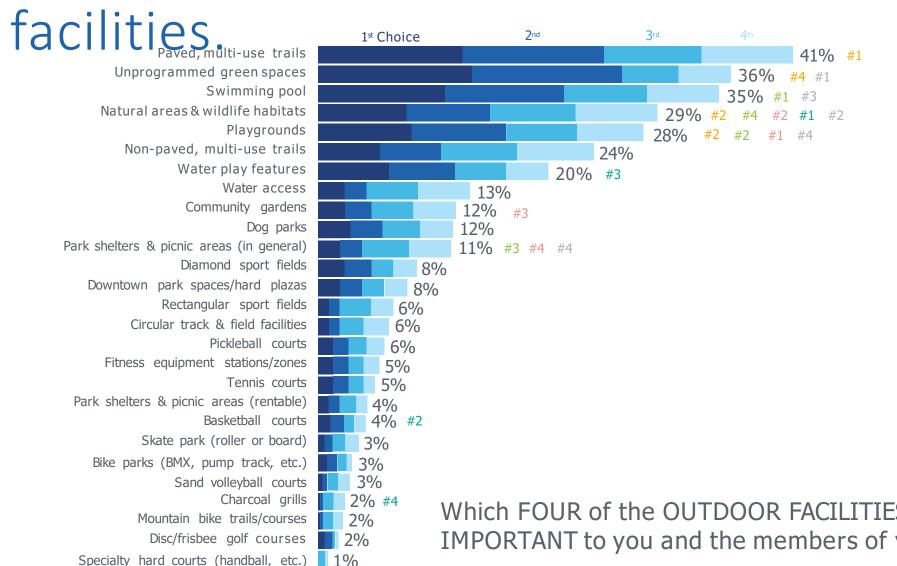
Of the places you visit, are you aware of which are City of Cleveland parks and which are Cleveland Metroparks?

Paved, multi-use trails and unprogrammed green spaces are the most important outdoor



Other

Paved, multi-use trails and unprogrammed green spaces are the most important outdoor



Other #3

Online Survey Open House **Nbhd Meeting** Youth Workshop Pop Up

Which FOUR of the OUTDOOR FACILITIES do you think are MOST IMPORTANT to you and the members of your household?

Paved, multi-use trails and unprogrammed green spaces are the most important outdoor



Flats & Northeast Southeast Southside Downtown Near East 1. Swimming 1. Swimming 1. Paved, multi-1. Swimming Unprogrammed pool pool use trails pool green spaces Playgrounds Water play 2. Water play 2. Playgrounds 2. Paved, multifeatures features 3. Paved, use trails Unprogrammed mulit-use 3. Playgrounds 3. Non-paved, trails Unprogrammed green spaces Paved, multimulti-use trails green spaces use trails Natural areas & wildlife habitats Downtown park spaces/hard plazas

Far West Near West 1. Paved, multi-1. Swimming pool Paved, multi-use trails Unprogrammed green spaces Unprogrammed green spaces areas & wildlife

Which FOUR of the OUTDOOR FACILITIES do you think are MOST IMPORTANT to you and the members of your household?

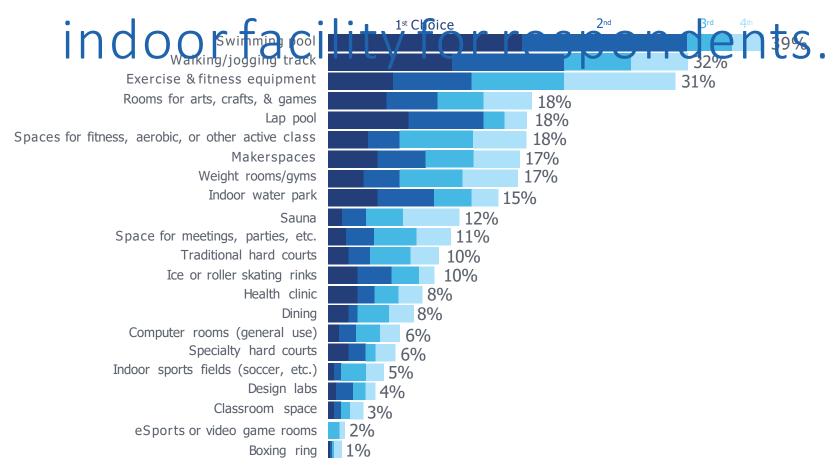
use trails

3. Natural

habitats

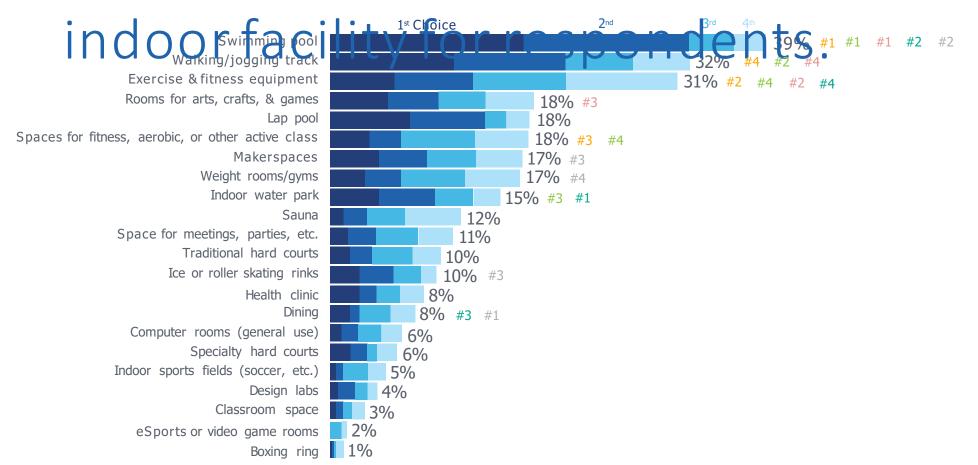
2.

Swimming pools are the most important



Which FOUR of the INDOOR FACILITIES do you think are MOST IMPORTANT to you and the members of your household?

Swimming pools are the most important



Online Survey
Open House
Nbhd Meeting
Youth Workshop
Pop Up

Which FOUR of the INDOOR FACILITIES do you think are MOST IMPORTANT to you and the members of your household?

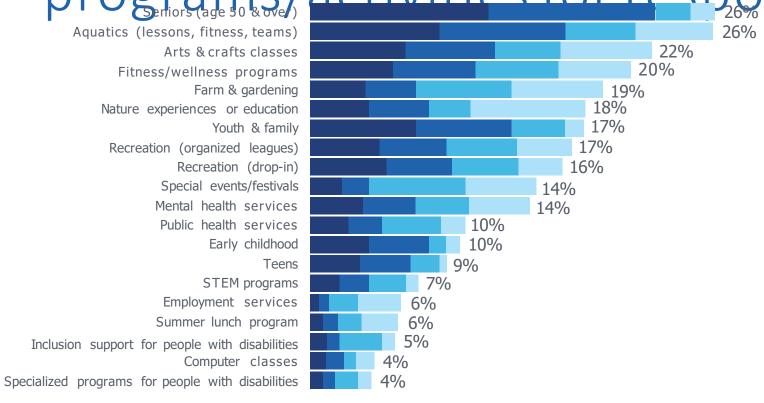
Swimming pools are the most important



Flats & Downtown Northeast Southeast Southside Far West Near East Near West 1. Swimming pool 1. Swimming 1. Swimming 1. Indoor sports 1. Swimming 1. Exercise 1. Swimming & fitness fields pool pool pool pool Walking/jogging equipment Walking/ 2. Walking/ 2. Exercise Rooms for arts. track 2. Lap pool jogging track & fitness 2. Swimming crafts & games jogging track Weight rooms/ 3. Walking/ equipment pool 3. Exercise 3. Exercise jogging track Classroom gyms 3. Walking/ 3. Walking/ & fitness & fitness space Exercise equipment jogging track equipment jogging track & fitness Makerspaces equipment Weight rooms/ gyms Space for meetings, parties, etc.

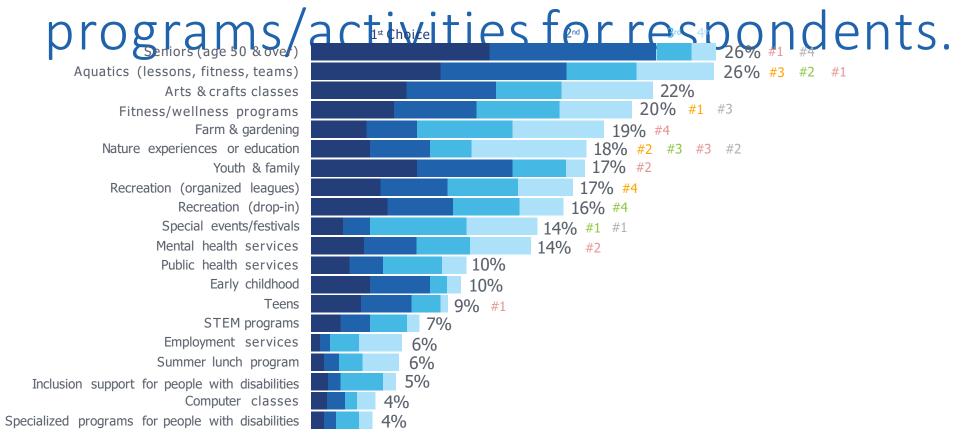
Which FOUR of the INDOOR FACILITIES do you think are MOST IMPORTANT to you and the members of your household?

Seniors and aquatics are the most important programs/activities for respondents.



Which FOUR of the PROGRAMS and ACTIVITIES do you think are MOST IMPORTANT to you and the members of your household?

Seniors and aquatics are the most important



Online Survey
Open House
Nbhd Meeting
Pop Up

Which FOUR of the PROGRAMS and ACTIVITIES do you think are MOST IMPORTANT to you and the members of your household?

Seniors and aquatics are the most important programs/activities for respondents. Aquatics (lessons, fitness, teams) 26%

Downtown 1. Recreation

Arts & crafts classes

(organized & drop-in)

3. Arts & crafts classes

Special events/ festivals

Northeast

1.Seniors

2. Aquatics 3. Fitness/

wellness programs

Arts & crafts classes

Near Fast

1.Seniors

2. Public health services

3. Mental health services

Flats & Southeast

1. Mental health services

2. Aquatics Seniors

22%

Youth & family

Southside

1. Youth & family

2. Teens

Recreation (drop-in)

services

Near West

Special events/ festivals

Mental health

1. Aquatics 2. Arts & crafts

classes

3. Seniors Recreation

(drop-in)

Nature experiences or education

Far West

1. Seniors

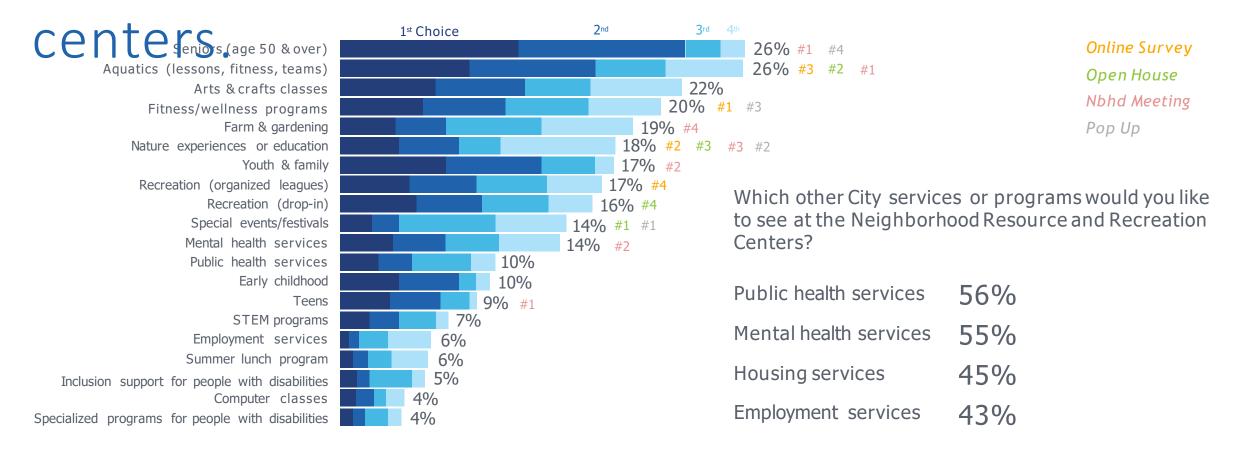
Aquatics

3. Arts & crafts classes

Fitness/ wellness programs

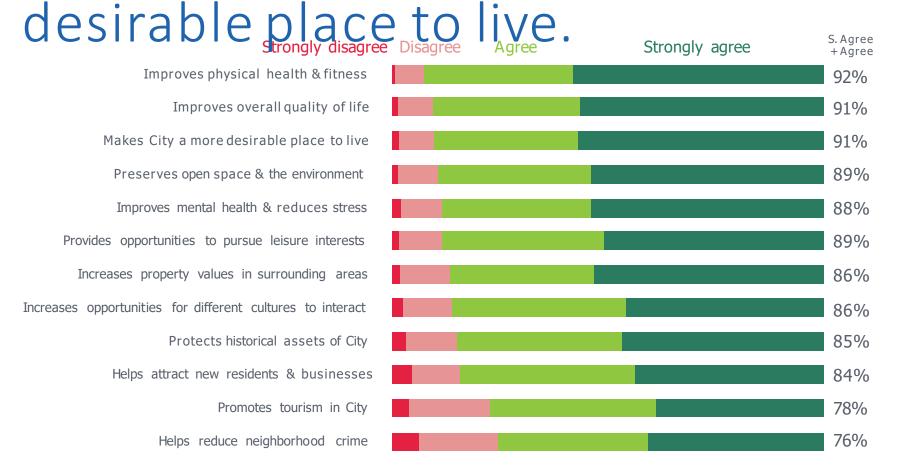
Which FOUR of the PROGRAMS and ACTIVITIES do you think are MOST IMPORTANT to you and the members of your household?

Majority of respondents would like to see public health and mental health services in rec



Which other City services or programs would you like to see at the Neighborhood Resource and Recreation Centers?

rec facilities improve physical health and quality of life, and make Cleveland a more



The following are some of the benefits you may receive from PARKS, TRAILS, RECREATION FACILITIES, AND PROGRAMS. For each potential benefit, please indicate your level of agreement.

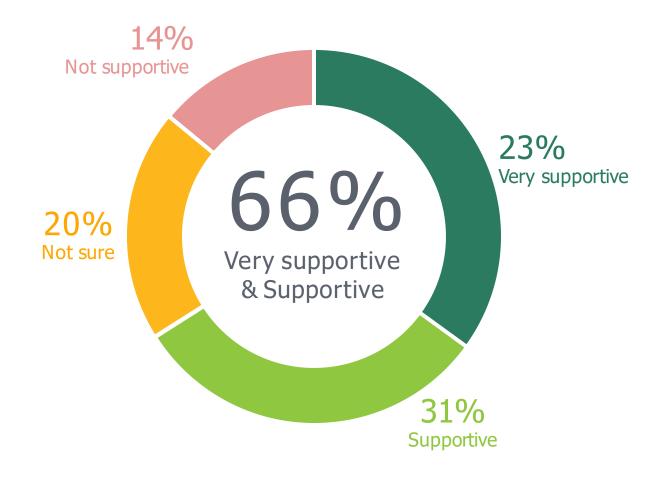
rec facilities improve physical health and quality of life, and make Cleveland a more



Online Survey
Open House
Pop Up

The following are some of the benefits you may receive from PARKS, TRAILS, RECREATION FACILITIES, AND PROGRAMS. For each potential benefit, please indicate your level of agreement.

2/3 of respondents are supportive of an increase in taxes or levies to fund parks & rec facilities.



How supportive are you of some increase in taxes or levies to fund the types of parks and recreation centers that are most important to you and your household?

Describe Cleveland parks & recreation in three words.



What is your favorite Cleveland park & recreation memory?

THEMES Baseball Doing Sunday **Swimming** Having picnics tournament with morning hikes Sports & recreation leagues with my grandma with my friend the family Events & festivals in the green Friends & family space at the park **Nature** monarch Kerruish Park migration soccer lesson Being able to go to a pool during covid Swimming at Estabrook Rec Center Connecting with and learning how to neighbors at Tremont Meeting fellow swim there Farmer's Market parents at playgrounds

What does Cleveland do well in parks & recreation?

THEMES

Offering a variety of free programs

Quantity of parks

Mowing and trash pick up

Renovations/Updates

When they make improvements, they do a good job.

Areas seemed to be well mowed.

Inclusive

programs

Provides a variety of programs and resources. Makes everyone feel welcome and like family. Takes care of children!

The number of parks, rec centers, and pools is impressive.

Grass cutting

Availability: we have a s***-ton of parks.

Having free resources and programs for all City residents. I know rec centers can be a safe space for many kids and teens that need it.

Renovations to parks have been really well received.

There are lots of parks and most of them do have some amenities, although they may be in need of repair.

What does Cleveland need to improve upon with parks & recreation in the future?

Too many parks in

Cleveland are un-

as a result.

programmed, and are

severely underutilized

THEMES

Maintenance

Updating facilities

Safety

Programming

Communication

Need to do a better job advertising what is offered at parks.

Lack of programs in parks for all ages.

Planting and establishing new trees, bushes and native plants.

Think beyond old fashioned parks with only concrete and metal. places for play and rest for everyone.

Regular maintenance of facilities, landscaping, and infrastructure is crucial to ensure that the amenities remain attractive, safe, and accessible to the public.

Enhancing safety measures, such as increased lighting, security patrols, and surveillance. There are so many parks they can't all be maintained well and some are deeply neglected.

More naturalized and beautiful areas would be great.

Have consistent and thorough programming for ALL ages at times working families can make it. What emerging trends or innovative ideas in parks & recreation would

you like to see in Cleveland?

THEMES

Inclusive play/design
Green/sustainable design
Identity

Mixed-use spaces

Connectivity

1-2 "big" municipal playgrounds and water parks that attract people from around the region.

Connectivity

city.

among different

spaces across the

Mixed use courts/sites, like Loew Park More trees, native plants and pollinator habitats.

> Multigenerational parks

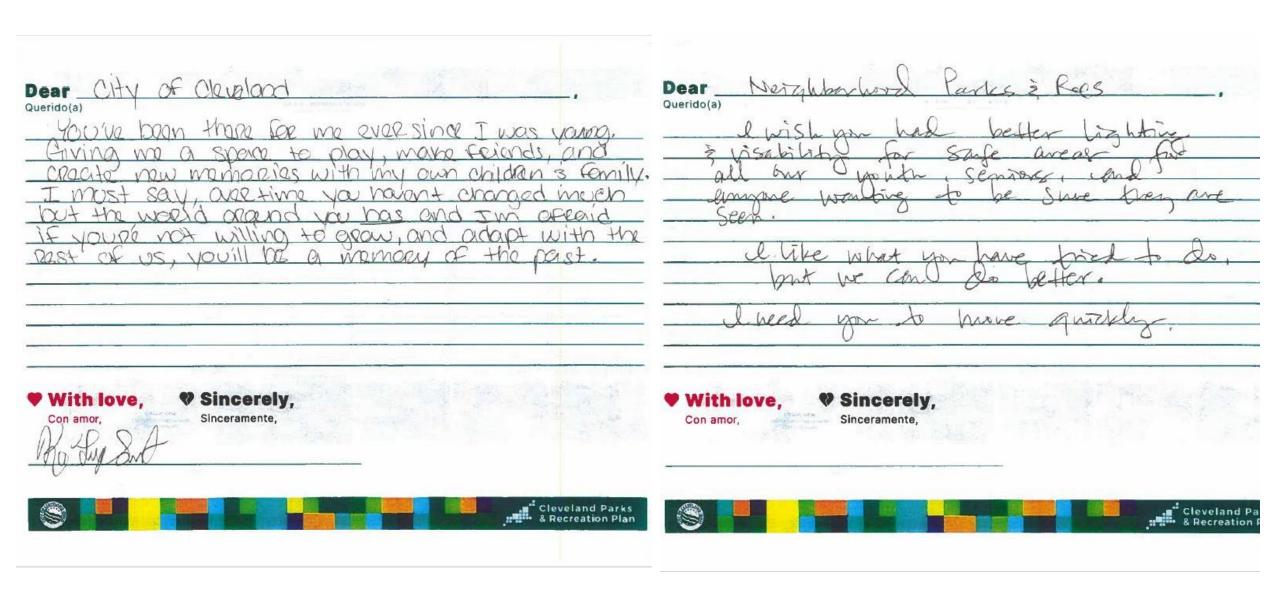
Lean into Cleveland's identity as the forest city - planting more trees is a simple way to add more beauty, privacy, and better for the environment.

Sustainable infrastructure that also provides character and visual interest.

Better connection to parks through protected bike paths and walking paths that make traveling to parks safe for kids, teens, and older adults from all around the neighborhood. Build a brand across all parks that makes them places people want to visit for their unique features.

Playspace for people of all ages and abilities moving beyond the old fashioned playground.







A design challenge is an opportunity to think deeply about solving a problem. Below are questions to think about for our design challenge today.

• THINK:

What do you like about your park/recreation center?

Ithas a Pool

What do you dislike about your park/recreation center?

Itis notoPen

UNDERSTAND: What needs to be better? For who?

3 CREATE: What's your design idea to make it better?

fix the Pool

designExplorr@

ATT SOME THE PARTY OF THE PARTY
A design challenge is an opportunity to think deeply about solving a problem. Below are questions to think about for our design challenge today.
THINK: What do you like about your park/recreation center? What I WA about Portx 5/Mcracken Can ers is that your park/recreation center? What do you dislike about your park/recreation center? What I don't really like is similarly to me unsale the chylor when I can be.
UNDERSTAND: What needs to be better? For who? The Socure NASS NAMES to be better For Adults, Children, Schors, and Thomasays. CREATE: What's your design idea to make it better? Rec
Try and hire we were well Use Metal Dadors Dadors
designExplorre

designExplorr workshop! Take a moment to fill out this form to tell us about you. We'd love to learn more about you and what you learned about design today. 1. What is your gender?	DATE:	GRADE/ SCHOOL: CHIZEN OCCO	
	2. What is your race/ethnicity? Alaska Native or Indigenous American Sian Black/African American Biracial/Multiracial		
☐ Male ☐ Non-binary			
Prefer not to sav			
E Prefer flot to say			
	□ Wh	ite/Caucasian	
	☐ Pre	fer not to say	
Is this the first time you had a lesson/workshop in design?	Are you interested in learning more about design after today's workshop?		
Yes	☑ Yes		
□ No	□ No		
5. What types of creative activities		ou ever thought about a creative	
do you enjoy? Select all that apply.		Select all that apply.	
Building with blocks, cardboard, legos, wire, or other materials		, Animation . Architecture	
Creating drawings on the		, Fashion design	
computer		Game design	
Creating videos		, Graphic design	
Dorawing shapes, letters, or	☐ Yes	, Landscape Architecture	
symbols Doodling or sketching in a		, Illustration	
notebook		, Industrial design	
Writing poems, music, or stories		, Interior design , Motion Graphics	
Creating something clay		, Motion Graphics , Photography	
☐/ Solving puzzles		, User Experience design	
	□ No	,	
7. Which of the following would you	F√l. Wa	tching videos & movies about design	
be interested in? Select all that apply.	List	ening to podcasts about design	
Learning about design careers	□ Lea	rning about where you can study design	
 Hearing about designer's work, 		er high school	
and how they became designers Receiving information and		wsing websites about design nething else (write in your answer)	
resources about design	⊥ Sor	neuming eise (write in your answer)	



A design challenge is an opportunity to think deeply about solving a problem. Below are questions to think about for our design challenge today.

O THINK:

What do you like about your park/recreation center?

spaces for people to
be active
What do you dislike about your park/recreation center?
Only appeals to some

only appeals to some

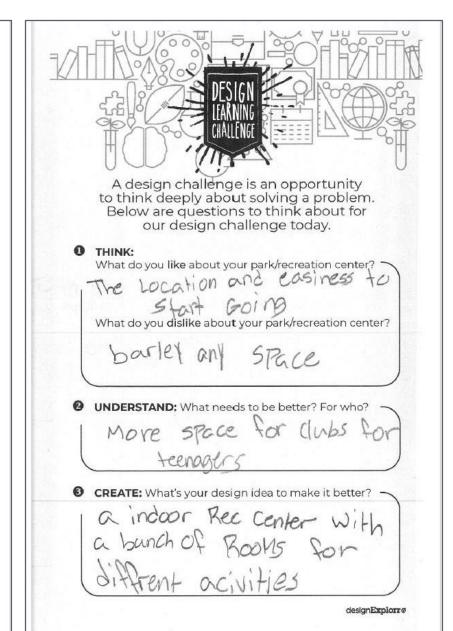
2 UNDERSTAND: What needs to be better? For who?

Easier access to rec Centers for Kids, teens, elders

6 CREATE: What's your design idea to make it better? -

plenty of parking/racks near fields of courts

designExplorre



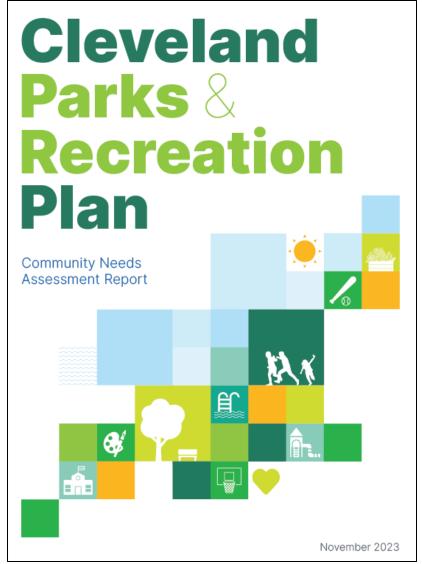
designExplorr workshop! Take a moment to fill out this form to tell us about you. We'd love to learn more about you and what you learned about design today.	DATE: GRADE/ 8/24/23 SCHOOL: L, n WIN L ZIP CODE: 44 00 2. What is your race/ethnicity? Alaska Native or Indigenous American Black/African American Black/African American Black/African American Black/African American		
1. What is your gender? Female Male Non-binary Prefer not to say			
3. Is this the first time you had a lesson/workshop in design? Yes	4. Are you interested in learning more about design after today's workshop? Yes No.		
	_ No		
5. What types of creative activities do you enjoy? Select all that apply. Building with blocks, cardboard, legos, wire, or other materials. Creating drawings on the computer. Creating videos. Drawing shapes, letters, or symbols. Doodling or sketching in a notebook. Writing poems, music, or stories. Creating drawings.	6. Have you ever thought about a creative career? Select all that apply. Yes, Arnimation Yes, Architecture Yes, Fashion design Yes, Game design Yes, Graphic design Yes, Landscape Architecture Yes, Illustration Yes, Industrial design Yes, Interior design Yes, Motion Graphics Yes, Photography Yes, User Experience design		
7. Which of the following would you be interested in? Select all that apply. Learning about design careers Hearing about designer's work, and how they became designers Receiving information and resources about design	Watching videos & movies about design Listening to podcasts about design Learning about where you can study design after high school Browsing websites about design Something else (write in your answer) ■ Browning websites about design Something else (write in your answer)		

Community Needs Assessment Report

Draft delivered November 2023

Making final edits now

To be published on project website soon and advertised by project P.R. consultant and Office of Communications



QUESETIONS? Cleveland Parks &

Recreation Plan

Planning Commission

Update on

Community December 15, 2023

Engagement





Special Presentation

January 5, 2024



Complete and Green Streets Update Presenter: Phil Kidd, City of Cleveland

COMPLETE & GREEN STREETS PROGAM UPDATE




CGS PROGRAM: 2011-2021

- > First CGS ordinance passed in 2011
- ➤ Resulted in 2013 Complete & Green Streets Typologies Plan
 - Street size, classification & CGS design suggestions for each street type
 - Envision rating system
 - New practices: recycled asphalt, Tree Damaged Sidewalk Repair Program (TDS)
- > Between 2011-2021:
 - 102 miles of bike lanes & sharrows
 - 3,986 pedestrian curbs ramps upgrades
 - 8,166 street trees added
 - Bicycling Magazine Ranking: 41st to 29th
 - Air Quality Index increased 18 points
 - Water advisory days decreased by 9



CGS PROGRAM TODAY

- ➤ 2019: Council begins drafting updated CGS ordinance
 - Stronger language around design guidance, advisory board oversight and transparency
- ➤ 2022: Updated ordinance passed adding the following:
 - CGS Staff Working Group (City of Cleveland)
 - Transportation Infrastructure Advisory Committee (TIAC)
 - Documenting comments & listing exceptions
 - Annual reporting around key metrics listed in ordinance
- Additional improvements:
 - Joint departmental project/funding coordination
 - Updates on all CGS related projects @ TIAC & CGS SWG
 - CGS + Trails newsletter (monthly)



COMPLEMENTARY INITIATIVES

- Vision Zero Action Plan
- Cleveland Tree Plan
- Climate Action Plan
- GCRTA Strategic Plan
- > ODOT Highway Safety Plan
- > ODOT Walk.Bike.Ohio Statewide
- Safe Routes to School
- > Transportation for Livable Communities (TLCI) Plans
- ➤ 15-Minute City Planning
- > Trust for Public Land's 10-Minute Walk to Parks
- ➤ Bike Cleveland City Thread Accelerated Mobility Playbook
- Citywide Mobility Plan (2024)



UPCOMING PROJECTS

- Payne Ave (E. 13 to E. 30) & Carnegie Ave (E. 55 to E. 79):
 - 38,000 sqft (1.5 miles) of tree lawn restoration
 - 142 street trees + 'no mow' grass pilot
- Residential street greening
- Safe Streets Funding (\$2.3M)
 - St. Clair Ave (E. 99-E.156) quick build + (8), 1-mile crash area analysis
- Cleveland Midway (Design)
- Lee Road (Southeast Side Promise)
 - \$15-\$20M CGS project
 - Coordination with Shaker Heights
 - Design (in progress) | Construction: 2027



Thank you!



Cleveland City Planning Commission

Special Presentations-Public Art



Special Presentation - Public

January 5, 2024

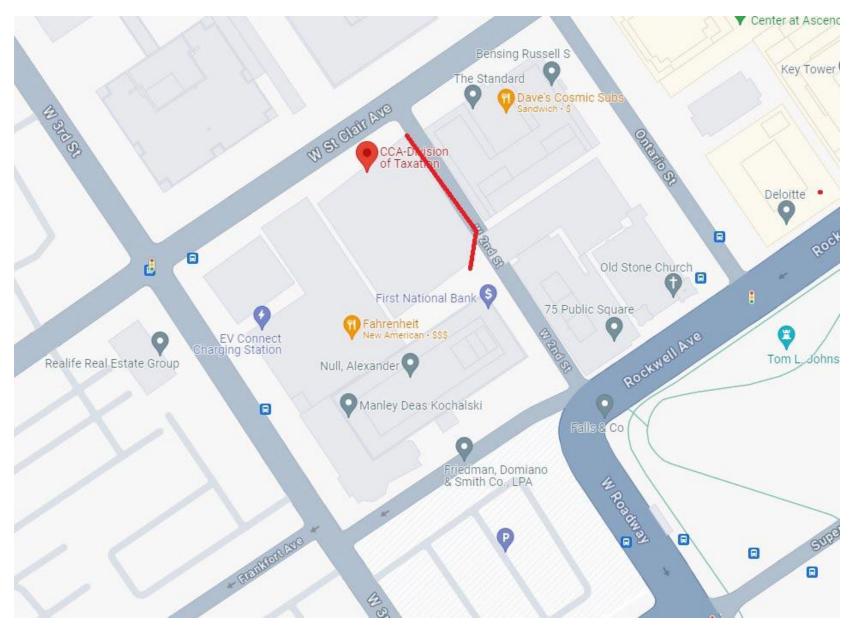


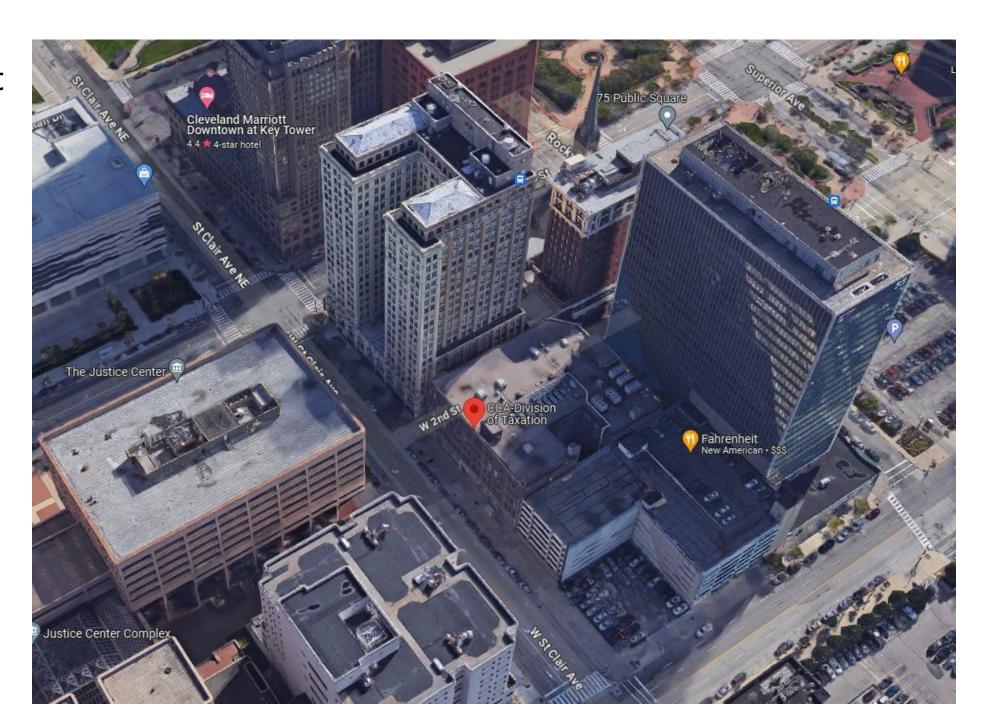
DF2023-072 - West 2nd Alley Beautification: Seeking Final Approval

Location: 205 West St Clair and West 2nd Alley

Representative: Alex Harnocz, Destination Cleveland

Location – 205 West St. Clair Ave







View from St. Clair Ave



View from Public Square




East on St. Clair Ave



West on St. Clair Ave

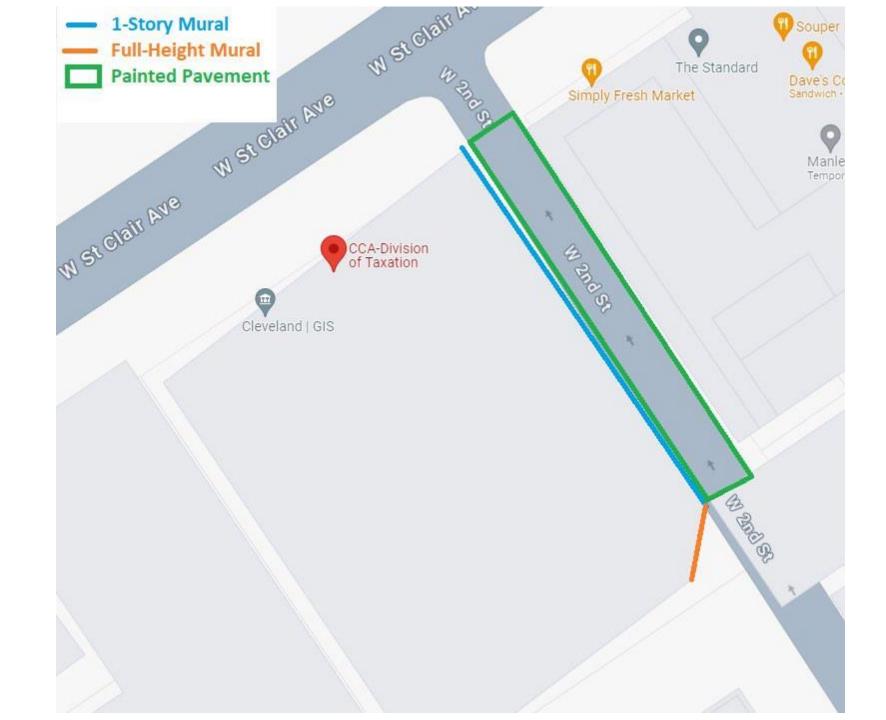


View out to Public Square



West down service alley

Extent of Design



Materials – Wall

- Heat-applied vinyl "rough wrap"
- Applied by Scherba Industries
- Colored shapes individually cut and applied
- Custom-cut around windows and obstructions



Example of material: Detroit Avenue & Warren Road in Lakewood Ohio

Materials – Roadway

- Sherwin-Williams Exterior Traffic Marking Paint
- Previously approved for Payne Avenue crosswalks




Brand Sherwin-Williams

MFR # Z90R00813-16


Zoro # G3125239

Country of Origin United States

Category Exterior Paints



Design Rendering



Design Rendering



Special Presentation - Public

January 5, 2024



DF2023-071 - Lone Sailor Monument: Seeking Final Approval

Location: Voinovich Park at Northcoast Harbor

Representative: Jodi McCue, AECOM

The Lone Sailor Installations Around the Country

INSTALLATIONS:


- 1. Washington, D.C.*
- Baton Rouge, LA
 Bremerton, WA

- Burlington, VT
 Charleston, NC
- 6. Ft. Lauderdale, FL
- 7. Great Lakes, IL 8. Jacksonville, FL
- Long Beach, CA
 Marin County, CA
- 11. Norfolk, VA
- 12. Orlando, FL
- 13. Pearl Harbor, HI
- 14. Waterloo, IA
- 15. West Haven, CT
- 16. Hagatna, Guam
- 17. Utah Beach, Normandy 18. Clev eland, OH (Fall 2024)

*Original Installation US Navy Memorial Washington, D.C. (National Park Service)









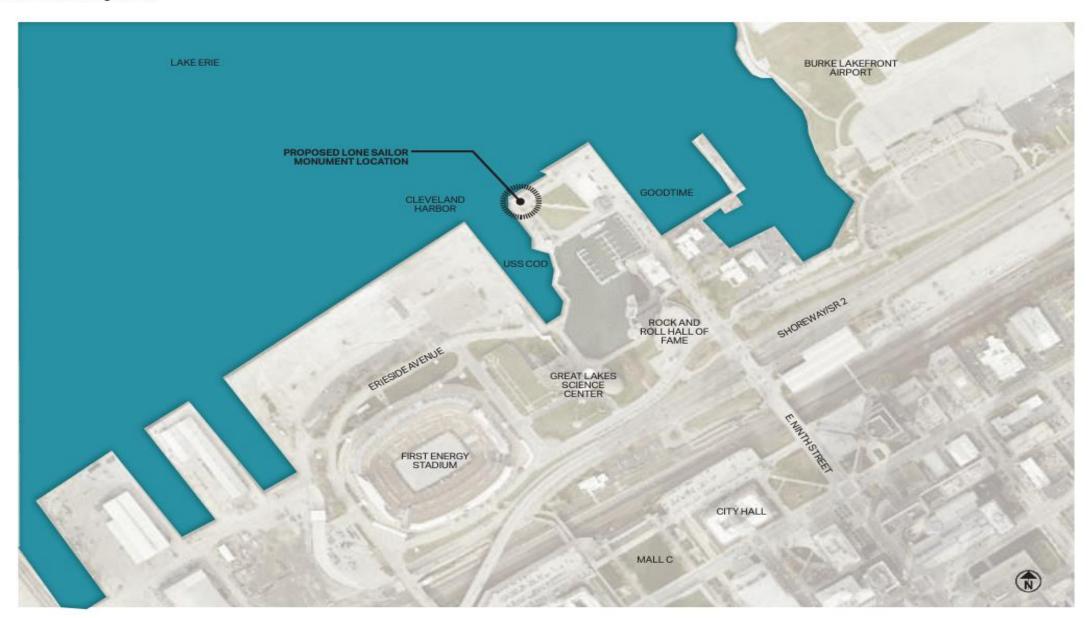






Site Context Plan

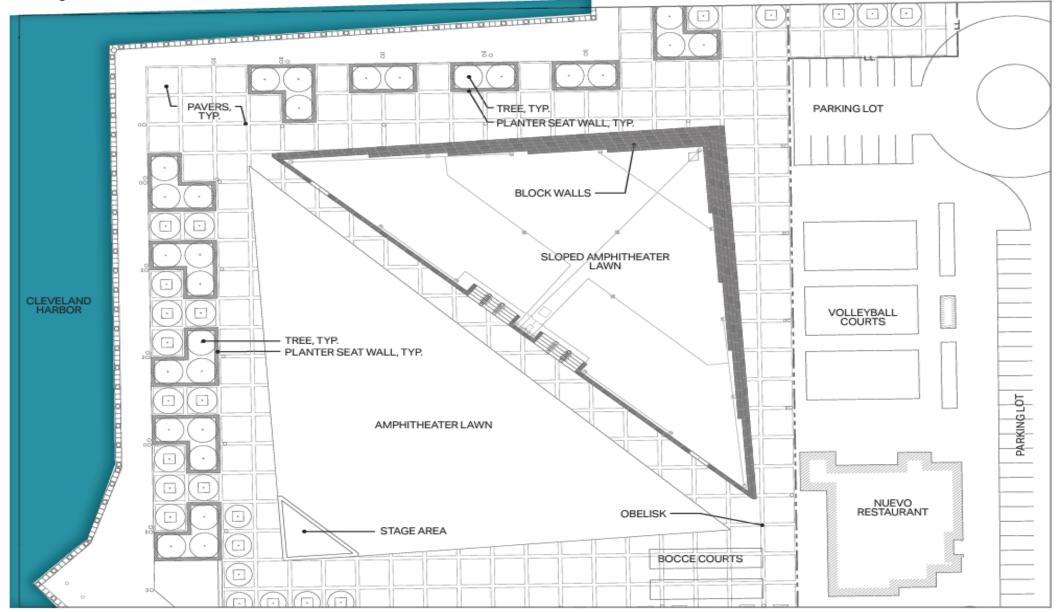




Site Context Perspective



Existing Conditions Plan







Existing Site Access/Streetview Images



View northwest at E.9th Street and Shoreway



Parking at northeast side of amphitheater



View northwest on E.9th Street approaching North Coast Harbor



Parking lot & drive at east side of North Coast Harbor




Entrance to parking lot at end of E.9th Street



City Right-of-Way

Existing Site Images at Proposed Lone Sailor Plaza



East approach to Lone Sailor Plaza from parking lot




View south from the proposed Lone Sailor Plaza area



View toward Lone Sailor Plaza



View toward Lone Sailor Plaza from obelisk



Lone Sailor Plaza area



Lone Sailor Plaza area

Site Plan







Site Plan Enlargement



Paver Edging Unilock Umbriano Townhall Basalt Size: 3'-7/8" x 9-7/8" x 2-3/4" Pattern: Sailor Course, Triple or Double-band



Paver Field Unilock Umbriano Winter Marvel Size: 7-7/8" x 15-3/4" x 2-3/4" Pattern: Herringbone



Reclaimed Pavers Reclaimed Granite Pavers (Soldiers & Sailors Memorial) Size: +/-7-1/4" x +/-7-1/4" x +/-2-1/4" Pattern: Radial

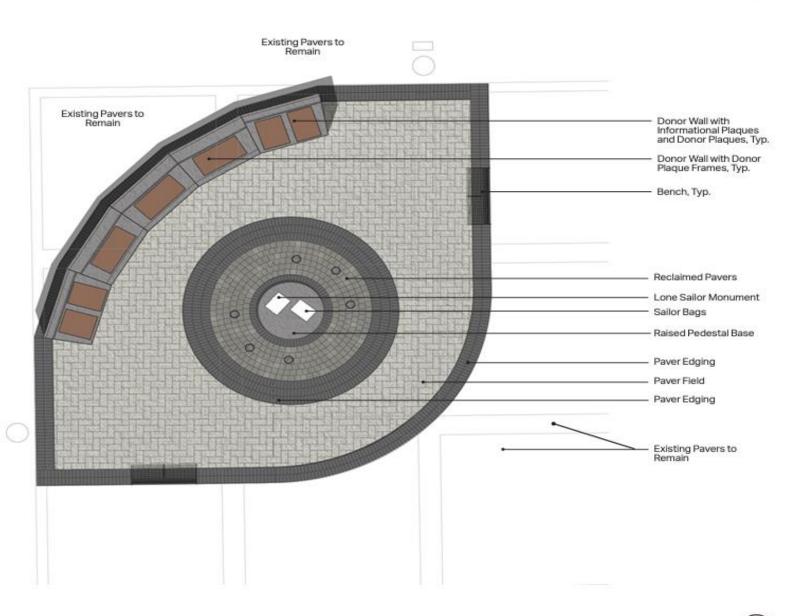


Donor Wall Polished Cast in Place Concrete (Medium Gray Color)



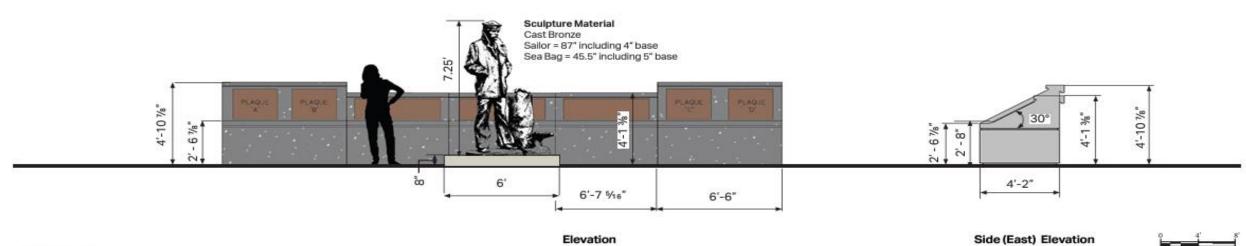


Sculpture Base Cast in Place Concrete (Sandstone Color)









Plaque Material

Cast Bronze with polished bronze border



Plaque A The Lone Sailor Cleveland 44"H x 30"W x 1/2" D



Plaque B The Lone Sailor Cleveland 38"H x 28"W x 1/2" D



Plaque C Donor Recognition #1 36"H x2 8"W x 1/2" D



Plaque D Donor Recognition #2 36"H x 28"W x 1/2" D

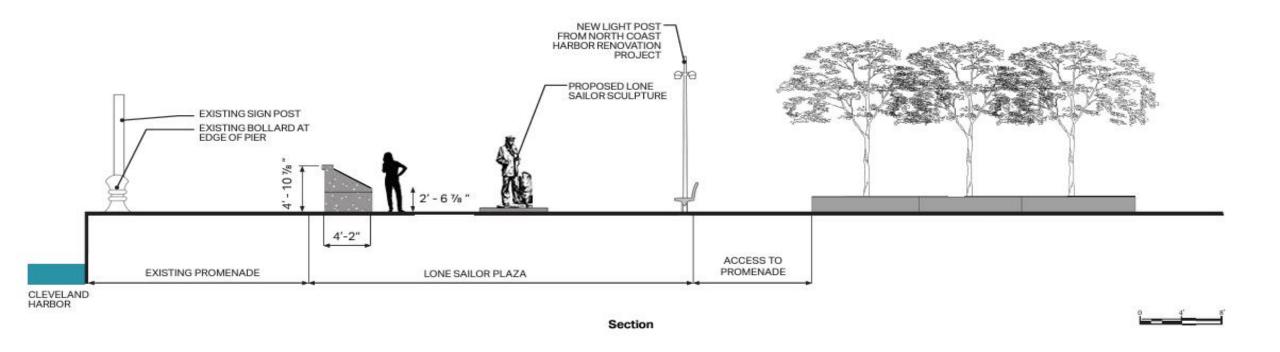
Plaque Material Cast Bronze with polished bronze border



Typical Donor Plaque 30"H x 60"W x 1/2" D Three (3) Total

History & Description Plaques





Lighting Plan



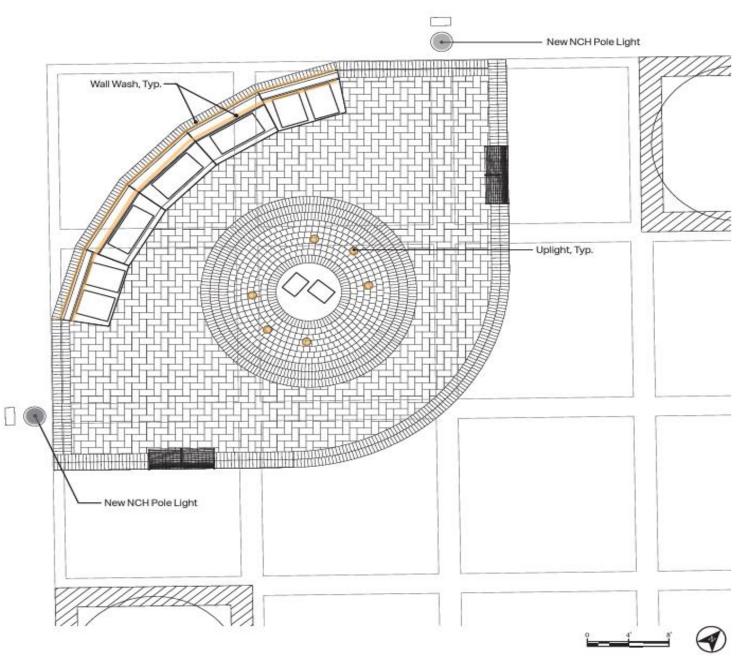
Pole Light Selux - Olivio Sistema Medio North Coast Harbor Upgrade



Uplight Hunza - In-grade Luminarie with Cast Aluminum Canister



Wall Wash Klus Extrusion Regulor




Site Furniture

DOWNTOWN/FLATS DESIGN REVIEW - FINAL - DECEMBER 21, 2023



Benches Landscape Structures - Park Vue

Arrival View of The Lone Sailor Statue & Plaza



The Lone Sailor Monument 3D model was provided by Artec Group Inc. (www.artec3d.com) and is licensed under the Creative Commons Attribution 3.0 Unported License.

View of Sculpture and Plaza from the Harbor




The Lone Sailor Monument 3D model was provided by Artec Group Inc. (www.artec3d.com) and is licensed under the Creative Commons Attribution 3.0 Unported License.

View of Sculpture and Plaza with City Skyline in Background (with flags)




The Lone Sailor Monument 3D model was provided by Artec Group Inc. (www.artec3d.com) and is licensed under the Creative Commons Attribution 3.0 Unported License.

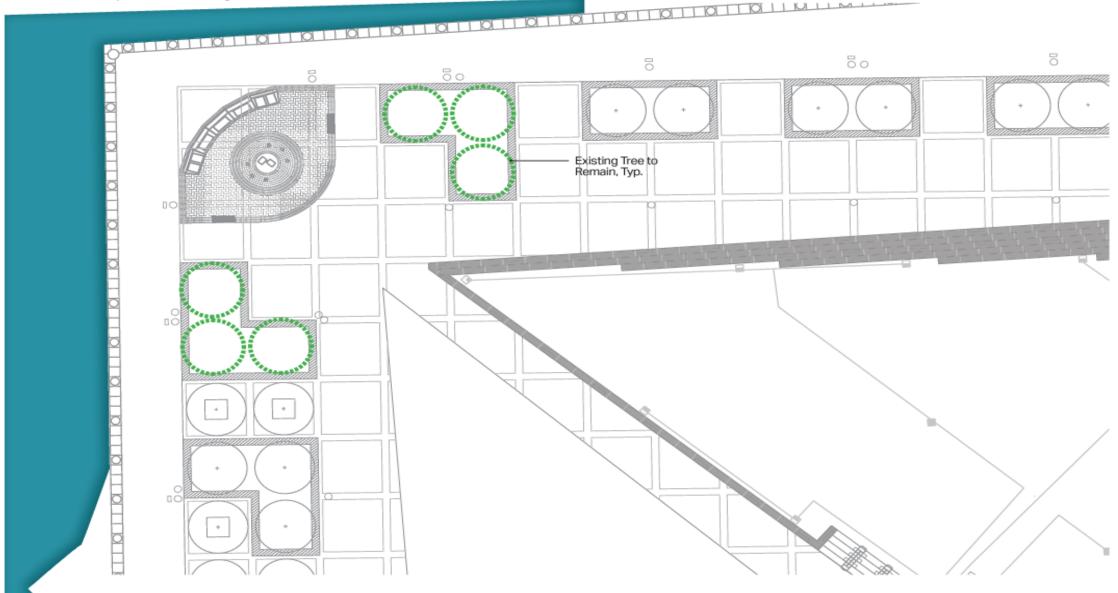
View of Sculpture and Plaza with City Skyline in Background (without flags)



The Lone Sailor Monument 3D model was provided by Artec Group Inc. (www.artec3d.com) and is licensed under the Creative Commons Attribution 3.0 Unported License.

APPENDIX - TREE REMOVAL STUDY OPTIONS





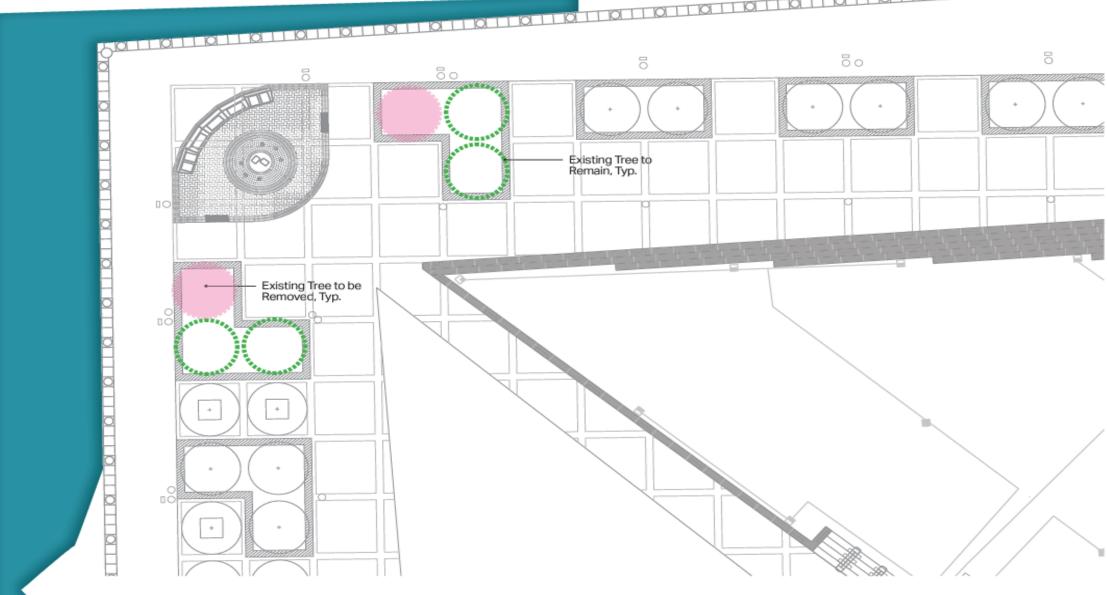




Tree Removal Options - Existing Conditions (Summer)



The Lone Sailor Monument 3D model was provided by Artec Group Inc. (www.artec3d.com) and is licensed under the Creative Commons Attribution 3.0 Unported License.



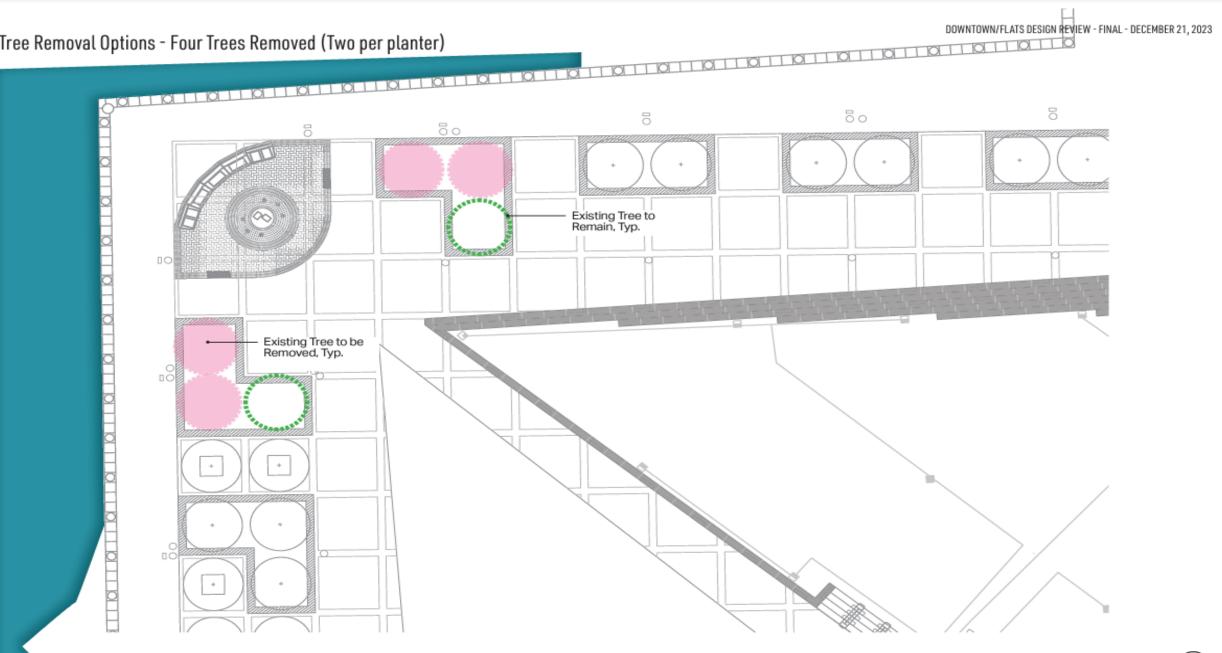




Tree Removal Options - Two Trees Removed (One per planter)




The Lone Sailor Monument 3D model was provided by Artec Group Inc. (www.artec3d.com) and is licensed under the Creative Commons Attribution 3.0 Unported License.



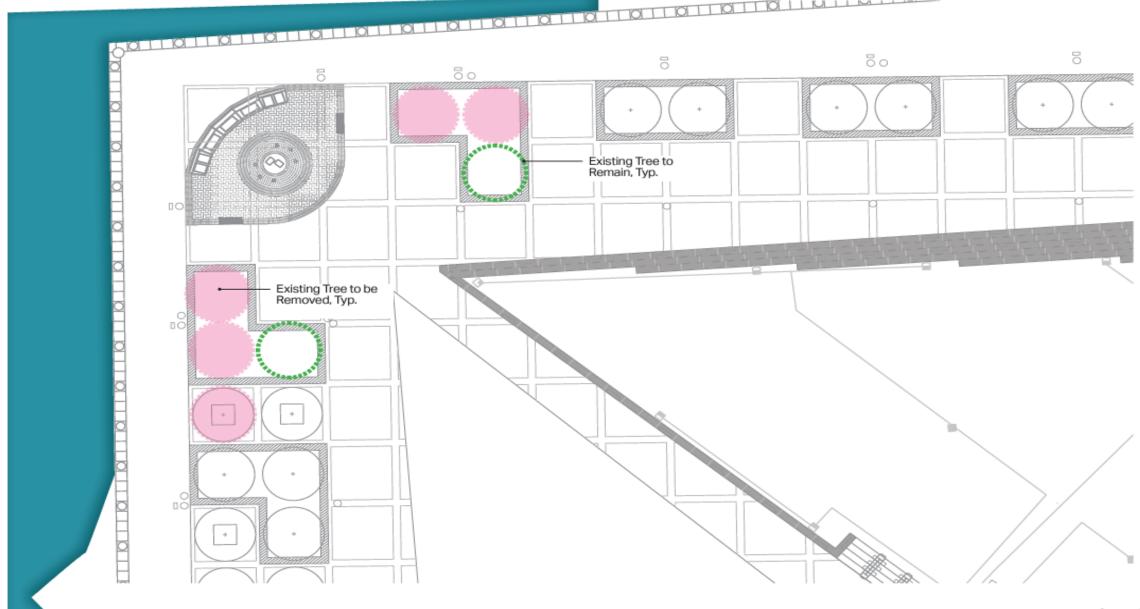




Tree Removal Options - Four Trees Removed (Two per planter)



The Lone Sailor Monument 3D model was provided by Artec Group Inc. (www.artec3d.com) and is licensed under the Creative Commons Attribution 3.0 Unported License.









The Lone Sailor Monument 3D model was provided by Artec Group Inc. (www.artec3d.com) and is licensed under the Creative Commons Attribution 3.0 Unported License.

Tree Removal Study - Comparison/Summary









USS Cleveland Legacy Foundation - The Lone Sailor Monument

Cleveland City Planning Commission

Director's Report



Cleveland City Planning Commission

Adjournment

